Market leader in Valuations and Chartered Engineering Services "WE KEEP YOU RISK FREE"



39/3, 1st Floor, Subhash Road Dehradun, Uttarakhand (248001) Ph: 7017919244, 9958632707

FILE NO. VIS (2021-22)-PL813-712-903

DATED:04/01/2022

VALUATION ASSESSMENT

OF

INDEPENDENT HOUSE

SITUATED AT

ICIPAL NO. 74, KHASRA NO. 815 AND 816MIN, NATIONAL ROAD, LAXMAN CHOWK, DEHRADUN, UTTARKHAND

> OWNER/S MRS. KELA DEVI

A/C: M/S. KWALITY CONSTRUCTION

- Corporate Valuers
- Business/ Enterprise/ Equity Valuations

REPORT PREPARED FOR

- EBANK OF INDIA, SMECC BRANCH, DEHRADUN
- Lender's Independent Engineers (LIE)
- Techno Economic Viability Consultants (TEV)
- Agency for Specialized Account Monitoring (ASM) sue/ concern or escalation you may please contact Incident Manager @ ates.org. We will appreciate your feedback in order to improve our services.
- Project Techno-Financial Advisors

Valuation TOR is available at www.rkassociates.org for reference.

- Chartered កក្តាក្រសួម per IBA Guidelines please provide your feedback on the report within 15 days of its submission after which report will be considered to be correct.
- Industry/ Trade Rehabilitation Consultants
- NPA Management

D-39, 2nd floor, Sector 2, Noida-201301 Ph - +91-0120-4110117, 4324647, +91 - 9958632707

CORPORATE OFFICE:

E-mail - valuers@rkassociates.org | Website: www.rkassociates.org

 Panel Valuer & Techno Economic Consultants for PSU Banks



VALUATION ASSESSMENT AS PER SBI FORMAT

Name & Address of Branch:	State Bank Of India, SMECC Branch, Dehradun
Name Of Customer (S)/ Borrower Unit	M/s. Kwality Construction

I.			GENERAL		
1.	Purp	ose for which the valuation is made	For Periodic Re-val	uation of the mor	tgaged property
2. a) Date of inspection 28/12/2021					
	b)	Date on which the valuation is made	04/01/2022		
3.	List	of documents produced for perusal	Documents	Documents	Documents
			Requested	Provided	Reference No.
			Total 04	Total 01	01
			documents	documents	7,
			requested.	provided.	
			Property Title	Copy of TIR	Dated-14-Feb-2018
			document		
			Completion	NA	
			Certificate		
			Approved Map	NA	
			Last paid Municipal	NA	
			Tax Receipt		
4.	Nam	e of the owner/s	Smt. Kela Devi		
	Addr	ess and Phone no. of the owner/s	Not Mentioned in th	ne documents.	

5. Brief description of the property

This Valuation report is prepared for independent residential house situated on the aforesaid address having total plot area of around 232.22 sq.yds. / 194.16 sq.mtr. as per the documents provided to us by the bank.

The independent residential house is built on Municipal No. 74, which is currently being owned by Smt. Kela Devi. The subject property was owned by Smt. Asha Devi which was later bequeathed to Smt. Kela Devi through will deed dated 12.07.1987 after the death of Smt. Asha Devi.

The owner of the subject property has constructed a 2 floor residential house on the said property with a total covered area measuring 374.58 sq.mtr / 4031.94 sq.ft as per the measurement done during the site survey.

The overall condition of the property is good with proper maintenance. The ground floor of the subject property has been constructed in the year 1989 and the first floor constructed in the year 2009. The exterior and interior finishing of the property is also good.

The subject property is located around 700 mtr. away from the main Saharanpur Road and can be easily approached by the National road. The subject property is located around a distance of around 1.5km. from the Dehradun railway station.

This report only contains general assessment & opinion on the Guideline Value and the indicative, estimated Market Value of the property for which Bank has asked to conduct the Valuation and found as per the information given in the copy of documents provided to us and/ or confirmed by the owner/owner representative to us at site which has been relied upon in good faith. It doesn't contain any other

FILE NO.: VIS (2021-22)-PL813-712-903 Valuation TOR is available at www.rkassociates.org

M/S. KWALITY CONSTRUCTION



This is a plain asset valuation based on the documents provided to us and it doesn't cover the inventor (chair, sofa, tables) of the subject office space. 6. Location of property a) Plot No. / Survey No. b) Door No. C) T. S. No. / Village d) Ward / Taluka e) Mandal / District f) Date of issue and validity of layout of approved map / plan g) Approved map / plan issuing authority h) Whether genuineness or authenticity of approved map / plan is verified i) Any other comments by our empaneled Valuers on authenticity of approved map / plan is verified b) Residential Area 7. Postal address of the property 8. a) City / Town b) Residential Area c) Commercial Area d) Industrial Area No g) Classification of the area a) High / Middle / Poor b) Urban / Semi Urban / Rural Cort. enactments (e.g. Urban and Ceiling Act) or notified under agency area / scheduled area / cantoment area 12. In case it is an agricultural land, any conversion to house site plots is contemplated 13. Boundaries of the property Are Boundaries matched Property of Coll. Bagchi Property of Others West Property of Smt. Ravi Bala House of Ravi Bala 14. Dimensions of the site A B		reco	mmendations of any sort.				
(chair, sofa, tables) of the subject office space. 6. Location of property a) Plot No. / Survey No. Khasra No.815 and 816 Min b) Door No. Laxman Chowk d) Ward / Taluka e) Mandal / District Dehradun f) Date of issue and validity of layout of approved map / plan g) Approved map / plan g) Approved map / plan suing authority h) Whether genuineness or authenticity of approved map / plan is verified No No 7. Postal address of the property Map not provided to us No 8. a) City / Town Dehradun b) Residential Area Yes C) Commercial Area No d) Industrial Area No 9. Classification of the area a) High / Middle / Poor Middle Semi Urban / Semi				10046	loguments provided to use	and it doesn't cover the inventory	
a) Plot No. / Survey No. Khasra No. 815 and 816 Min b) Door No. Municipal No. 74 c) T. S. No. / //illage Laxman Chowk d) Ward / Taluka e) Mandal / District Dehradun f) Date of issue and validity of layout of approved map / plan issuing authority h) Whether genuineness or authenticity of approved map / plan is verified i) Any other comments by our empaneled Valuers on authenticity of approved plan 7. Postal address of the property Municipal No. 74, Khasra No. 815 And 816 Min, Nati Road, Laxman Chowk, Dehradun, Uttarkhand b) Residential Area Yes c) Commercial Area No d) Industrial Area No e) Classification of the area a) High / Middle / Poor b) Urban / Semi Urban / Rural Semi Urban Coming under Corporation limit/ Village Panchayat / Municipality 11. Whether covered under any State / Central Govt. enactments (e.g. Urban and Ceiling Act) or notified under agency area / scheduled area / cantonment area 12. In case it is an agricultural land, any conversion to house site plots is contemplated 13. Boundaries of the property Are Boundaries of the property Are Boundaries matched Yes from the available documents Directions As per Copy of TIR Actual founder 3 (2th. wide assage Road 12ft. wide East Property of Others Land of Others Vivest Property of Smt. Ravi Bala House of Ravi Bala		(chai	ir, sofa, tables) of the subject o			ind it doesn't cover the inventory	
b) Door No. c) T. S. No. / Village d) Ward / Taluka e) Mandal / District f) Date of issue and validity of layout of approved map / plan g) Approved map / plan issuing authority h) Whether genuineness or authenticity of approved plan is verified i) Any other comments by our empaneled Valuers on authenticity of approved plan is verified i) Any other comments by our empaneled Valuers on authenticity of approved plan 7. Postal address of the property Municipal No. 74, Khasra No. 815 And 816 Min, Nati Road, Laxman Chowk, Dehradun, Uttarkhand 8. a) City / Town Dehradun b) Residential Area c) Commercial Area No d) Industrial Area No 10. Classification of the area a) High / Middle / Poor b) Urban / Semi Urban / Rural Coming under Corporation limit/ Village Panchayat / Municipality 11. Whether covered under any State / Central Govt. enactments (e.g. Urban and Ceiling Act) or notified under agency area / scheduled area / cantonment area 12. In case it is an agricultural land, any conversion to house site plots is contemplated 13. Boundaries of the property Are Boundaries matched Property of Col. Bagchi Property of Owner South 12 ft. wide passage Road 12ft. wide Froperty of Others Land of Others West Property of Smt. Ravi Bala	6.	Loca					
c) T. S. No. / Village d) Ward / Taluka e) Mandal / District Dehradun f) Date of issue and validity of layout of approved map / plan g) Approved map / plan issuing authority h) Whether genuineness or authenticity of approved map / plan is verified i) Any other comments by our empaneled Valuers on authenticity of approved plan 7. Postal address of the property b) Residential Area Yes c) Commercial Area No d) Industrial Area No g) Classification of the area a) High / Middle / Poor b) Urban / Semi Urban / Rural Semi Urban 10. Coming under Corporation limit/ Village Panchayat / Municipality 11. Whether covered under any State / Central Govt. enactments (e.g. Urban and Ceiling Act) or notified under agency area / scheduled area / cantonment area 12. In case it is an agricultural land, any conversion to house site plots is contemplated 13. Boundaries of the property Are Boundaries matched Yes from the available documents Directions As per Copy of TIR Actual found at Site Property of Others Land of Others West Property of Others Land of Others West Property of Others Land of Others West Property of Smt. Ravi Bala		a)				Min	
d) Ward Taluka e) Mandal / District Dehradun f) Date of issue and validity of layout of approved map / plan g) Approved map / plan issuing authority h) Whether genuineness or authenticity of approved plan is verified i) Any other comments by our empaneled Valuers on authenticity of approved plan 7. Postal address of the property 8. a) City / Town Dehradun b) Residential Area Yes c) Commercial Area No d) Industrial Area No d) Industrial Area No 9. Classification of the area a) High / Middle / Poor Middle b) Urban / Semi Urban / Rural Semi Urban Coming under Corporation limit/ Village Panchayat / Municipality 11. Whether covered under any State / Central Govt. enactments (e.g. Urban and Ceilling Act) or notified under agency area / scheduled area / cantonment area 12. In case it is an agricultural land, any conversion to house site plots is contemplated 13. Boundaries of the property Are Boundaries matched Yes from the available documents Directions As per Copy of TIR Actual found at Site Property of Others Land of Others West Property of Others Land of Carriadan Actual Froperty of Smt. Ravi Bala House of Ravis Bala		b)	Door No.				
e) Mandal / District f) Date of issue and validity of layout of approved map / plan g) Approved map / plan issuing authority h) Whether genuineness or authenticity of approved map / plan is verified i) Any other comments by our empaneled Valuers on authenticity of approved plan 7. Postal address of the property Mount of approved plan 8. a) City / Town Dehradun b) Residential Area Yes c) Commercial Area No d) Industrial Area No 9. Classification of the area a) High / Middle / Poor b) Urban / Semi Urban / Rural Semi Urban 10. Coming under Corporation limit/Village Panchayat / Municipality 11. Whether covered under any State / Central Govt. enactments (e.g. Urban and Ceiling Act) or notified under agency area / scheduled area / cantonment area 12. In case it is an agricultural land, any conversion to house site plots is contemplated 13. Boundaries of the property Are Boundaries matched Yes from the available documents Directions As per Copy of TIR Actual found at Site Property of Others Land of Others West Property of Smt. Ravi Bala House of Ravi Bala		c)	T. S. No. / Village		Laxman Chowk		
f) Date of issue and validity of layout of approved map / plan issuing authority h) Whether genuineness or authenticity of approved plan is verified i) Any other comments by our empaneled Valuers on authenticity of approved plan 7. Postal address of the property Municipal No. 74, Khasra No. 815 And 816 Min, Nati Road, Laxman Chowk, Dehradun, Uttarkhand Dehradun b) Residential Area No d) Industrial Area No 9. Classification of the area a) High / Middle / Poor Middle b) Urban / Semi Urban / Rural Semi Urban / Municipal No. 74, Khasra No. 815 And 816 Min, Nati Road, Laxman Chowk, Dehradun, Uttarkhand No 7. Postal address of the property Middle No d) Industrial Area No 10. Commercial Area No 11. Whether covered under any State / Central Govt. enactments (e.g. Urban and Ceiling Act) or notified under agency area / scheduled area / cantonment area 12. In case it is an agricultural land, any conversion to house site plots is contemplated 13. Boundaries of the property Are Boundaries matched Yes from the available documents North Property of Col. Bagchi Property of Owner South 12 ft. wide passage Road 12ft. wide East Property of Smt. Ravi Bala House of Ravi Bala		d)	Ward / Taluka				
g) Approved map / plan issuing authority h) Whether genuineness or authenticity of approved map / plan is verified i) Any other comments by our empaneled Valuers on authenticity of approved plan 7. Postal address of the property Municipal No. 74, Khasra No. 815 And 816 Min, Nati Road, Laxman Chowk, Dehradun, Uttarkhand b) Residential Area Yes c) Commercial Area No d) Industrial Area No 9. Classification of the area a) High / Middle / Poor b) Urban / Semi Urban / Rural Semi Urban 10. Coming under Corporation limit/ Village Panchayat / Municipality 11. Whether covered under any State / Central Govt. enactments (e.g. Urban and Ceiling Act) or notified under agency area / scheduled area / cantonment area 12. In case it is an agricultural land, any conversion to house site plots is contemplated 13. Boundaries of the property Are Boundaries matched Yes from the available documents Directions As per Copy of TIIR Actual found at Site Property of Others Land of Others West Property of Smt. Ravi Bala House of Ravi Bala		e)	Mandal / District		Dehradun		
authority h) Whether genuineness or authenticity of approved map / plan is verified i) Any other comments by our empaneled Valuers on authenticity of approved plan 7. Postal address of the property Municipal No. 74, Khasra No. 815 And 816 Min, Nati Road, Laxman Chowk, Dehradun, Uttarkhand 8. a) City / Town Dehradun b) Residential Area Yes c) Commercial Area No d) Industrial Area No 9. Classification of the area a) High / Middle / Poor b) Urban / Semi Urban / Rural Semi Urban 10. Coming under Corporation limit/ Village Panchayat / Municipality 11. Whether covered under any State / Central Govt. enactments (e.g. Urban and Ceiling Act) or notified under agency area / scheduled area / cantonment area 12. In case it is an agricultural land, any conversion to house site plots is contemplated 13. Boundaries of the property Are Boundaries matched Yes from the available documents Directions As per Copy of TIR Actual found at Site North Property of Col. Bagchi Property of Owner South 12 ft. wide passage Road 12ft. wide East Property of Others Land of Others West Property of Smt. Ravi Bala House of Ravi Bala		f)	-	layout	Cannot comment since a	pproved map not provided to us	
authenticity of approved map / plan is verified i) Any other comments by our empaneled Valuers on authenticity of approved plan 7. Postal address of the property Municipal No. 74, Khasra No. 815 And 816 Min, Nati Road, Laxman Chowk, Dehradun, Uttarkhand 8. a) City / Town Dehradun b) Residential Area Yes c) Commercial Area No d) Industrial Area No Classification of the area a) High / Middle / Poor Middle b) Urban / Semi Urban / Rural Semi Urban 10. Coming under Corporation limit/ Village Panchayat / Municipality 11. Whether covered under any State / Central Govt. enactments (e.g. Urban and Ceiling Act) or notified under agency area / scheduled area / cantonment area 12. In case it is an agricultural land, any conversion to house site plots is contemplated 13. Boundaries of the property Are Boundaries matched Yes from the available documents Directions As per Copy of TIR Actual found at Site Property of Col. Bagchi Property of Owner South 12 ft. wide passage Road 12ft. wide East Property of Others Land of Others West Property of Smt. Ravi Bala		g)		issuing	Cannot comment since a	pproved map not provided to us	
empaneled Valuers on authenticity of approved plan 7. Postal address of the property 8. a) City / Town Dehradun b) Residential Area Yes c) Commercial Area No d) Industrial Area No Eclassification of the area a) High / Middle / Poor Middle b) Urban / Semi Urban / Rural Semi Urban 10. Coming under Corporation limit/ Village Panchayat / Municipality 11. Whether covered under any State / Central Govt. enactments (e.g. Urban and Ceilling Act) or notified under agency area / scheduled area / cantonment area 12. In case it is an agricultural land, any conversion to house site plots is contemplated 13. Boundaries of the property Are Boundaries matched Yes from the available documents Directions As per Copy of TIR Actual found at Site North Property of Col. Bagchi Property of Owner South 12 ft. wide passage Road 12ft. wide East Property of Smt. Ravi Bala House of Ravi Bala		h)	authenticity of approved may		Map not provided to us		
Road, Laxman Chowk, Dehradun, Uttarkhand 8. a) City / Town		i)	empaneled Valuers on auth	-	No		
b) Residential Area Yes c) Commercial Area No d) Industrial Area No 9. Classification of the area a) High / Middle / Poor Middle b) Urban / Semi Urban / Rural Semi Urban 10. Coming under Corporation limit/ Village Panchayat / Municipality 11. Whether covered under any State / Central Govt. enactments (e.g. Urban and Ceiling Act) or notified under agency area / scheduled area / cantonment area 12. In case it is an agricultural land, any conversion to house site plots is contemplated 13. Boundaries of the property Are Boundaries matched Yes from the available documents Directions As per Copy of TIR Actual found at Site North Property of Col. Bagchi Property of Owner South 12 ft. wide passage Road 12ft. wide East Property of Smt. Ravi Bala House of Ravi Bala	7.	Post	al address of the property				
c) Commercial Area No d) Industrial Area No 9. Classification of the area a) High / Middle / Poor Middle b) Urban / Semi Urban / Rural Semi Urban 10. Coming under Corporation limit/ Village Panchayat / Municipality 11. Whether covered under any State / Central Govt. enactments (e.g. Urban and Ceiling Act) or notified under agency area / scheduled area / cantonment area 12. In case it is an agricultural land, any conversion to house site plots is contemplated 13. Boundaries of the property Are Boundaries matched Yes from the available documents Directions As per Copy of TIR Actual found at Site North Property of Col. Bagchi Property of Owner South 12 ft. wide passage Road 12ft. wide East Property of Others Land of Others West Property of Smt. Ravi Bala	8.						
d) Industrial Area No 9. Classification of the area a) High / Middle / Poor Middle b) Urban / Semi Urban / Rural Semi Urban 10. Coming under Corporation limit/ Village Panchayat / Municipality 11. Whether covered under any State / Central Govt. enactments (e.g. Urban and Ceiling Act) or notified under agency area / scheduled area / cantonment area 12. In case it is an agricultural land, any conversion to house site plots is contemplated 13. Boundaries of the property Are Boundaries matched Yes from the available documents Directions As per Copy of TIR Actual found at Site North Property of Col. Bagchi Property of Owner South 12 ft. wide passage Road 12ft. wide East Property of Others Land of Others West Property of Smt. Ravi Bala		b) Residential Area					
9. Classification of the area a) High / Middle / Poor Middle b) Urban / Semi Urban / Rural Semi Urban 10. Coming under Corporation limit/ Village Panchayat / Municipality 11. Whether covered under any State / Central Govt. enactments (e.g. Urban and Ceiling Act) or notified under agency area / scheduled area / cantonment area 12. In case it is an agricultural land, any conversion to house site plots is contemplated 13. Boundaries of the property Are Boundaries matched Yes from the available documents Directions As per Copy of TIR Actual found at Site North Property of Col. Bagchi Property of Owner South 12 ft. wide passage Road 12ft. wide East Property of Others Land of Others West Property of Smt. Ravi Bala House of Ravi Bala		c)	Commercial Area		No		
a) High / Middle / Poor b) Urban / Semi Urban / Rural Semi Urban 10. Coming under Corporation limit/ Village Panchayat / Municipality 11. Whether covered under any State / Central Govt. enactments (e.g. Urban and Ceiling Act) or notified under agency area / scheduled area / cantonment area 12. In case it is an agricultural land, any conversion to house site plots is contemplated 13. Boundaries of the property Are Boundaries matched Yes from the available documents Directions As per Copy of TIR Actual found at Site North Property of Col. Bagchi Property of Owner South 12 ft. wide passage Road 12ft. wide East Property of Others Land of Others West Property of Smt. Ravi Bala House of Ravi Bala		d)	Industrial Area		No		
b) Urban / Semi Urban / Rural Semi Urban 10. Coming under Corporation limit/ Village Panchayat / Municipality 11. Whether covered under any State / Central Govt. enactments (e.g. Urban and Ceiling Act) or notified under agency area / scheduled area / cantonment area 12. In case it is an agricultural land, any conversion to house site plots is contemplated 13. Boundaries of the property Are Boundaries matched Yes from the available documents Directions As per Copy of TIR Actual found at Site North Property of Col. Bagchi Property of Owner South 12 ft. wide passage Road 12ft. wide East Property of Others Land of Others West Property of Smt. Ravi Bala House of Ravi Bala	9.	Classification of the area					
10. Coming under Corporation limit/ Village Panchayat / Municipality 11. Whether covered under any State / Central Govt. enactments (e.g. Urban and Ceiling Act) or notified under agency area / scheduled area / cantonment area 12. In case it is an agricultural land, any conversion to house site plots is contemplated 13. Boundaries of the property Are Boundaries matched Yes from the available documents Directions As per Copy of TIR Actual found at Site North Property of Col. Bagchi Property of Owner South 12 ft. wide passage Road 12ft. wide East Property of Others Land of Others West Property of Smt. Ravi Bala House of Ravi Bala		a)	High / Middle / Poor				
Village Panchayat / Municipality 11. Whether covered under any State / Central Govt. enactments (e.g. Urban and Ceiling Act) or notified under agency area / scheduled area / cantonment area 12. In case it is an agricultural land, any conversion to house site plots is contemplated 13. Boundaries of the property Are Boundaries matched Property of Col. Bagchi Property of Owner South 12 ft. wide passage Road 12ft. wide East Property of Others Land of Others West Property of Smt. Ravi Bala House of Ravi Bala		b)	Urban / Semi Urban / Rural		Semi Urban		
Govt. enactments (e.g. Urban and Ceiling Act) or notified under agency area / scheduled area / cantonment area 12. In case it is an agricultural land, any conversion to house site plots is contemplated 13. Boundaries of the property Are Boundaries matched Yes from the available documents Directions As per Copy of TIR Actual found at Site North Property of Col. Bagchi Property of Owner South 12 ft. wide passage Road 12ft. wide East Property of Others Land of Others West Property of Smt. Ravi Bala House of Ravi Bala	10.	Villa	ge Panchayat / Municipality		MDDA		
conversion to house site plots is contemplated 13. Boundaries of the property Are Boundaries matched Directions North Property of Col. Bagchi South 12 ft. wide passage East Property of Others West Property of Smt. Ravi Bala House of Ravi Bala	11.	Govi	t. enactments (e.g. Urban and or notified under agency	Ceiling	Not applicable		
Are Boundaries matched Yes from the available documents	12.	conversion to house site plots is		-	Not applicable		
Directions As per Copy of TIR Actual found at Site North Property of Col. Bagchi Property of Owner South 12 ft. wide passage Road 12ft. wide East Property of Others Land of Others West Property of Smt. Ravi Bala House of Ravi Bala	13.						
North Property of Col. Bagchi Property of Owner South 12 ft. wide passage Road 12ft. wide East Property of Others Land of Others West Property of Smt. Ravi Bala House of Ravi Bala		Are					
South 12 ft. wide passage Road 12ft. wide East Property of Others Land of Others West Property of Smt. Ravi Bala House of Ravi Bala							
East Property of Others Land of Others West Property of Smt. Ravi Bala House of Ravi Bala			North	Pro	operty of Col. Bagchi	Property of Owner	
West Property of Smt. Ravi Bala House of Ravi Bala			South	1	2 ft. wide passage	Road 12ft. wide	
ciates Valluo			East		Property of Others	Land of Others	
14.1 Dimensions of the site A			West	Prop	perty of Smt. Ravi Bala	intes Valu	
	14.1	Dim	ensions of the site		Α	B	

FILE NO.: VIS (2021-22)-PL813-712-903 Valuation TOR is available at www.rkassociates.org

Page 2 of 26

M/S. KWALITY CONSTRUCTION



			As per the Deed	Actuals (As per Survey)
	North	Not me	ntioned in the documents	36 ft.
	South	Not mentioned in the documents		36 ft.
	East	Not me	ntioned in the documents	58 ft.
	West	Not me	ntioned in the documents	58 ft.
14.2	Latitude, Longitude & Co-Ordinates Of Industrial Property		30°19'02.0"N 78°01'13	.8"E
15.	Extent of the site		232.22 sq.yds. / 194.16 s	sq.mtr. (As per the documents)
16.	Extent of the site considered for valuation (least of 14 A & 14 B)		232.22 sq.yds. / 194.16	sq.mtr. (As per the documents)
17.	. Whether occupied by the owner / tenant?		Owner	-
	If occupied by tenant, since how lo	ng?	N.A.	
	Rent received per month.		N.A.	

II.	CHARACTI	ERISTICS OF THE SITE
1.	Classification of locality	Residential Area
2.	Development of surrounding areas	Residential
3.	Possibility of frequent flooding / sub- merging	No
4.	Feasibility to the Civic amenities like school, hospital, bus stop, market etc.	Civic Amenities such as School and Market is available in close vicinity at a distance of around 1km. from the subject property. The nearest railway station is around 1.5 km. away from the property.
5.	Number of Floors	2 (Ground + First Floor)
6.	Type of Structure	RCC framed pillar beam column structure on RCC slab
7.	Type of use to which it can be put	Residential purpose
8.	Any usage restriction	Yes, It's in a residential area and nearby properties mostly are being used for residential purpose.
9.	Is plot in town planning approved layout?	Yes
10.	Corner plot or intermittent plot?	Intermittent Plot
11.	Road facilities	Yes
12.	Type of road available at present	Bitumen Surfaced Road
13.	Width of road – is it below 20 ft. or more than 20 ft.	Below 20 ft.
14.	Is it a land – locked land?	No
15.	Water potentiality	Water Submersible
16.	Underground sewerage system	Yes
17.	Is power supply available at the site?	Yes
18.	Advantage of the site	The subject property is in highly developing residential area.
19.	Special remarks, if any, like threat of acquisition of land for public service purposes, road widening or applicability of CRZ provisions etc. (Distance from seacoast / tidal level must be incorporated)	None None

FILE NO.: VIS (2021-22)-PL813-712-903 Valuation TOR is available at www.rkassociates.org



PART B	VALUATION OF LAND

1.	Size of Plot	232.22 sq.yds. / 194.16 sq.mtr. (As per the documents)
	North & South	~ 36 ft.
	East & West	~ 58 ft.
2.	Total extent of the plot	232.22 sq.yds. / 194.16 sq.mtr. (As per the documents)
	Area adopted on the basis of	Property documents & site survey both
	Remarks & observations, if any	None
3.	Prevailing market rate (Along with details	References on prevailing market Rate/ Price trend of
	/reference of at least two latest	the property and Details of the sources from where the
	deals/transactions with respect to adjacent	information is gathered (from property search sites &
	properties in the areas)	local information)
		1. Name: Mr. Siddharth
		Contact No.: +91-9837045885
		Size of the Property: Approx. 300 sq. yds.
	,	Rates/ Price informed: Rs.30,000/- to Rs.32,000/- per
		sq.yds.
		Comment: As per the discussion held with the above
		mentioned property dealer we came to know that the
		availability of residential plots in the subject locality is
		less. The rates for plots in the subject locality is ranging
		between Rs.30,000/- to Rs.32,000/- per sq. yds.
		2. Name: Dei Dranarties
	*	2. Name: Raj Properties Contact No.: +91-9897083445
		The production of the second o
		Size of the Property: Approx. 300 sq. yds. Rates/ Price informed: Residential Plots for
		Rs.28,000/- to Rs.32,000/- per sq. yds (Negotiable)
		Comment: As per the discussion held with the above
		mentioned property dealer we came to know that the
		availability of plots in the subject locality is very less
		and the rate range for plots in the subject locality is between Rs.28,000/- to Rs.32,000/- per sq.yds
		(Negotiable)
		(Negotiable)
		During our micro market survey and discussion with local
		inhabitants and property dealer we came to know following
		information:
		mornida.
		The prevailing rates for properties in the subject locality
		depends on the size, shape, frontage, approach road
		location and proximity to civic amenities.
		2. The subject locality is located in the prime residential
		locality on the National road.
		3. The availability of residential land in the locality is very
		less and most of the plots are occupied and the owners

M/S. KWALITY CONSTRUCTION



		 have constructed residential independent building on the plots. 4. The nearest railway station is around 1.5 km. away from the subject locality. 5. The locality is a well-developed residential locality and the demand for property is good.
		The available rate range for plots in the subject locality admeasuring 300 sq.yds is between Rs.28,000/- to Rs.32,000/- per sq.yds
		Since the subject property is a residential independent house lying in the subject locality on National road in Dehradun bounded with roads one sides and considering all the above factors such as size, shape, frontage, approach road width and location we are in the view that the rate for the subject land can be considered Rs.30,000/per sq. yds.
		No authentic last two transactions details could be known. However prospective transaction details as per information available on public domain and gathered during site survey is mentioned above. Valuation Assessment Factors of the report and the screenshots of the references are annexed in the report for reference.
3.	Guideline rate obtained from the Registrar's	Rs.16,000/- per sq. mtr.
	office (an evidence thereof to be enclosed)	Land: 194.16 sq. mtr. X Rs.16,000/- per sq. mtr Rs.31,06,560/-
4.	Assessed / adopted rate of valuation	Rs.32,000/- per sq.yds
5.	Estimated value of land (A)	Market Value: Land: 232.22 sq.yds. X Rs.32,000/- per sq.yds Rs.69,66,600/-

d Consulta



Page 6 of 26

PART C

VALUATION OF BUILDING

1.	Techr	nical details of the building	Construction done based on labourers using average quality	•
	a)	Type of Building (Residential / Commercial/ Industrial)	Residential	
	b)	Type of construction (Load bearing / RCC/ Steel Framed)	RCC framed pillar beam column	structure on RCC slab.
	c)	Year of construction	Ground Floor – 1989 First Floor - 2009	
	d)	Number of floors and height of each floor including basement, if any	2 (Ground + First Floor)	
	e)	Plinth area floor-wise	Covered Area Ground Floor – 187.29 sq.mtr / First Floor - 187.29 sq.mtr / 201	
	f)	Condition of the building	Good	
	i.	Interior Finishing	Simple Plastered Walls	
	ii.	Exterior Finishing	Simple plastered walls	
2.	Status	s of Building Plans/ Maps	Cannot comment since no appr	oved map given to us
	g)	Date of issue and validity of layout of approved map / plan	Cannot comment since no appr	oved map given to us
	h)	Is Building as per approved Map	Cannot comment since no appr	oved map given to us
	i)	Whether genuineness or authenticity of approved map / plan is verified	Cannot comment since approve to us.	ed map is not provided
	j)	Any other comments by our empaneled valuers on authentic of approved plan	No	
	k)	Details of alterations/ deviations/ illegal construction/ encroachment noticed in the structure from the original approved plan	NA	
	Valua	tion of Structure		
	l)	Market Value of Structure	Total Area - 374.58 sq.mtr / 403 Rs.1200/- per sq. ft. X 4031.94 TOTAL = Rs.48,38,328/-	Company and the second
	m)	Guideline Value of Structure	Ground Floor – 187.29 sq.mtr / Rs.12,000/- per sq.mtr X 187.29 Rs.16,27,175/- First Floor - 187.29 sq.mtr / 20	9 sq.mtr X 0.724
			Rs.12,000/- per sq.mtr X 187.29 Rs.19,55,307/- TOTAL – Rs.35,82,482/-	· ·
6.		SPECIFICATIONS OF CONSTRU	ICTION (FLOOR-WISE) IN RESI	PECT OF
S.No.		Description	Ground floor	Other floors
1.	Found	dation	RCC	RCC
2.	Grour	nd Floor	RCC	pssociatos Values

M/S. KWALITY CONSTRUCTION



3.	Superstructure	RCC	RCC
4.	Joinery / Doors & Windows (please furnish	Aluminum windows and	
	details about size of frames, shutters, glazing,	Wooden Door , Glass	
	fitting etc. and specify the species of timber)	Panels	
5.	RCC works	completed	completed
6.	Plastering	completed	completed
7.	Flooring, Skirting, dadoing	completed	completed
8.	Special finish as marble, granite, wooden	completed	completed
	paneling, grills, etc.		
9.	Roofing including weather proof course	completed	completed
10.	Drainage	Yes, underground	
		drainage system exists in	
		the area	
S.No.	Description	Ground floor	Other floors
1.	Compound wall	Yes	NA
	Height	~ 8 Ft.	NA
	Length		NA
	Type of construction	RCC walls	NA
2.	Electrical installation		
	Type of wiring	Internal	
	Class of fittings (superior / ordinary / poor)	Superior	
	Number of light points	NA	
			NA
	Fan points	NA	NA
	Spare plug points	NA	NA
	Any other item	NA	NA
3.	Plumbing installation		
	a) No. of water closets and their type	NA	NA
	b) No. of wash basins	NA	NA
	c) No. of urinals	NA	NA
	d) No. of bath tubs	NA	NA
	e) Water meter, taps, etc.	NA	NA
	f) Any other fixtures	NA	NA



FILE NO.: VIS (2021-22)-PL813-712-903 Valuation TOR is available at www.rkassociates.org

Page 7 of 26

M/S. KWALITY CONSTRUCTION



PART D	EXTRA ITEMS

1.	Portico	NA
2.	Ornamental front door	NA
3.	Sit out/ Verandah with steel grills	NA
4.	Overhead water tank	NA
5.	Extra steel/ collapsible gates	NA
6.	Total (C)	NA

PART E AMENITIES

1.	Wardrobes	NA
2.	Glazed tiles	NA
3.	Extra sinks and bath tub	NA
4.	Marble / Ceramic tiles flooring	NA
5.	Interior decorations	NA
6.	Architectural elevation works	NA
7.	Paneling works	NA
8.	Aluminum works	NA
9.	Aluminum hand rails	NA
10.	False ceiling	NA
	Total (D)	NA

PART F **MISCELLANEOUS**

1.	Separate toilet room	NA	
2.	Separate lumber room	NA	
3.	Separate water tank/ sump	NA	
4.	Trees, gardening	NA	
	Total (E)	NA	

PART G **SERVICES**

	Total (F)	NA	sigles Vov
5.	Pavement	NA	
4.	C. B. deposits, fittings etc.	NA	
3.	Compound wall	NA	
2.	Drainage arrangements	NA	
1.	Water supply arrangements	NA	



PART H

CONSOLIDATED VALUATION ASSESSMENT OF THE INDUSTRY

S.No.	Particulars	Govt. Circle/ Guideline Value	Indicative & Estimated Prospective Fair Market Value
1.	Land (A)	Rs.31,06,560/-	Rs.69,66,600/-
2.	Structure Construction Value (B) (B)	Rs.35,82,482/-	Rs.48,38,328/-
3.	Extra Items (C)		
4.	Amenities (D)		
5.	Miscellaneous (E)		
6.	Services (F)		
7.	Total Add (A+B+C+D+E+E+F)	Rs.66,89,042/-	Rs.1,18,04,928/-
8.	Additional Premium if any		
	Details/ Justification		
9.	Deductions charged if any		
	Details/ Justification		
10.	Total Indicative & Estimated Prospective Fair Market Value#		Rs.1,18,04,928/-
11.	Rounded Off		Rs.1,18,00,000/-
12.	Expected Realizable Value [^] (@ ~15% less)		Rs.1,00,30,000/-
13.	Expected Forced Distress Sale Value* (@ ~25% less)		Rs.88,50,000/-

(RUPEES ONE CRORE EIGHTEEN LAKHS ONLY)

	(.	TOPELS ONE CHOICE EIGHTEEN LAKING ONET)
i.	Justification for more	Circle rates are determined by the District administration as per their own
	than 20% difference in	theoretical internal policy and Market rates are adopted based on current practical
	Market & Circle Rate	market dynamics which is explained clearly in Valuation Assessment Factors
ii.	Concluding comments & Disclosures if any	 This Valuation report is prepared based on the copies of the documents/ information which interested organization or customer could provide to us out of the standard checklist of documents sought from them and further based on our assumptions and limiting conditions. All such information provided to us has been relied upon in good faith and we have assumed that it is true and correct. Legal aspects for eg. Investigation of title, ownership rights, lien, charge, mortgage, lease, verification of documents from originals, etc. has to be taken care by legal experts/ Advocates. This report only contains technical & market information which came to knowledge during course of the assignment. It doesn't contain any recommendations.
		This report is prepared following our Standard Operating Procedures & Best Practices, Limitations, Conditions, Remarks, Important Notes, Valuation TOR.

M/S. KWALITY CONSTRUCTION



	DECLARATION BY VALUER FIRM						
i.	As a result of my appraisal and analysis, it is my considered opinion that the present fair market value of the above property in the prevailing condition with aforesaid specifications is Rs.1,18,00,000/- (Rupees One Crore Eighteen Lakhs Only) The Realizable value of the above property is Rs.1,00,30,000/- (Rupees One Crore Thirty Thousand only). The book value of the above property as ofXXX is Rs Rupees only and the distress value Rs.88,50,000/- (Rupees Eighty Eight Lakhs Fifty Thousand only).						
ii.	Name & Address of Valuer		K. Associates Valuers & Techno Engine	eering Consultants Pvt.			
	company		- 39, 2nd floor, Sector- 2, Noida	No. of Dance			
iii.	Enclosed Documents	S.No	Documents	No. of Pages			
		i.	General Details	01			
		ii.	Screenshot of the price trend references of the similar related	U I			
			properties available on public domain				
	*	iii.	Google Map	01			
		iv.	Photographs	04			
		V.	Copy of Circle Rate	01			
		vi.	Survey Summary Sheet	02			
		vii.	Valuer's Remark	02			
		viii.	Copy of relevant papers from the	05			
			property documents referred in the				
	Total Number of Dages in the		Valuation				
iv.	Total Number of Pages in the Report with Enclosures						
V.	Engineering Team worked on the report	SURVEYED BY: AE. Deepak Joshi					
		PREPARED BY: AE Nikhil Rajan					
		REVIE	EWED BY: HOD Valuations				

	DECLARATION BY BANK						
i.	The undersigned has inspected the property detailed in the Valuation Report datedon We are satisfied that the fair and reasonable market value of the property is Rs(Rsonly).						
ii.	Name of Bank of Manager						
iii.	Name of Branch						
iv.	Signature						

FILE NO.: VIS (2021-22)-PL813-712-903 Valuation TOR is available at www.rkassociates.org

Page 10 of 26



ANNEXURE: I- ASSUMPTIONS | REMARKS | LIMITING CONDITIONS

: 1	Qualification in TIR/Mitigation Suggested, if any:None.
1.	
ii	Is property SARFAESI compliant: Yes
iii.	Whether property belongs to social infrastructure like hospital, school, old age home etc.: No
iv.	Whether entire piece of land on which the unit is set up / property is situated has been mortgaged or to be mortgaged:
	Yes, already mortgaged
V.	Details of last two transactions in the locality/area to be provided, if available: Information couldn't be found.
vi.	Any other aspect which has relevance on the value or marketability of the property: This report is prepared following
	our standard operating procedures & best practices, limitations, conditions, remarks, Important Notes, Valuation TOR.
	1. This Valuation report is prepared based on the copies of the documents/ information which interested organization
	or customer could provide to us out of the standard checklist of documents sought from them and further based
	on our assumptions and limiting conditions. All such information provided to us has been relied upon in good faith
	and we have assumed that it is true and correct. Verification or cross checking of the copy of the documents
	provided to us from the originals has not been done at our end.
	Legal aspects for e.g. investigation of title, ownership rights, lien, charge, mortgage, lease, etc. are not considered
	in this report. It is assumed and taken into account that the concerned Bank/ Financial Institution has got the legal
	verification cleared by the competent Advocate while requesting for the Valuation report.
	3. Value varies with the Purpose/ Date/ Condition prevailing in the market. We recommend not to refer the Value of
	the asset given in this report if any of these points are different from the one mentioned aforesaid in the Report.
	We also recommend that the indicative estimated Value in the Valuation Report holds good only upto the period
	of 3 months from the date of Valuation.

R.K ASSOCIATES IMPORTANT NOTES

<u>DEFECT LIABILITY PERIOD</u> - In case of any query/ issue or escalation you may please contact Incident Manager by writing at valuers@rkassociates.org. We try our level best to ensure maximum accuracy in the Calculations done, Rates adopted and various other data points & information mentioned in the report but still can't rule out typing, human errors or any other mistakes. In case you find any mistake, variation, discrepancy or inaccuracy in any data point of the report, please help us by bringing all such points into our notice in writing at valuers@rkassociates.org within 30 days of the report delivery, to get these rectified timely, failing which R.K Associates won't be held responsible for any inaccuracy in any manner. Also if we will not hear back anything from you within 30 days, we will assume that report is correct in all respect and no further claim of any sort will be entertained thereafter. We would welcome and appreciate your feedback & suggestions in order to improve our services.

Our DATA RETENTION POLICY is of ONE YEAR. After this period we remove all the concerned records related to the assignment from our repository. No clarification or query can be answered after this period due to unavailability of the data.

COPYRIGHT FORMAT - This report is prepared on the copyright format of R.K Associates to serve our clients in the best possible way. Legally no one can copy or distribute this format without prior approval from R.K Associates. It is meant only for the organization as mentioned on the cover page of this report. Distribution or use of this format other than R.K Associates will be seen as unlawful act and necessary legal action can be taken against the defaulters.

IF REPORT IS USED FOR BANK/ FIS

NOTE: As per IBA Guidelines in case the valuation report submitted by the valuer is not in order, the banks / Fls shall bring the same to the notice of the valuer within 15 days of submission for rectification and resubmission. In case no such communication is received, it shall be presumed that the valuation report has been accepted.

At our end we have not verified the authenticity of any documents provided to us. Bank is advised to verify the genuineness of the property documents before taking any credit decision.



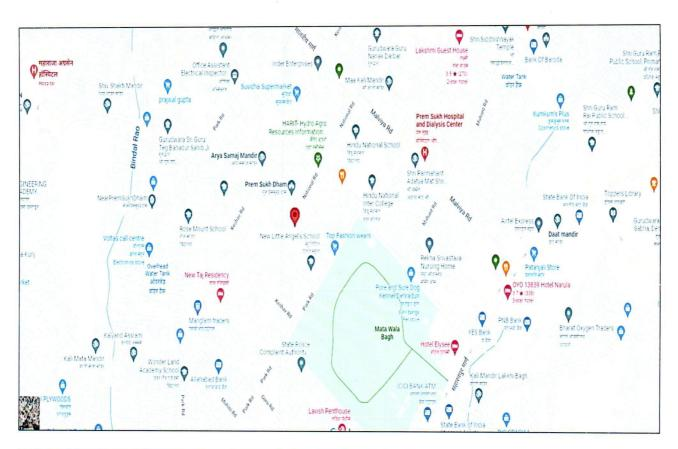
ANNEXURE: II- REFERENCES ON PRICE TREND OF THE SIMILAR RELATED PROPERTIES

NO REFERENCE FOR SIMILAR PROPERTY AVAILABLE ON PUBLIC DOMAIN





ANNEXURE: III - GOOGLE MAP LOCATION







ANNEXURE: IV - PHOTOGRAPHS OF THE PROPERTY








Page 15 of 26







Page 16 of 26







ANNEXURE: V- COPY OF CIRCLE RATE

नगरीय क्षेत्र निबंधन उप—जिला देहरादून (प्रमुख मार्गों से 350 मीटर की दूरी को छोडकर) अकृषि बहुम्जलीय वाणिज्यिक भवन प्रमुख मार्ग / वाणिज्यिक भवन की दर (सुपर एरिया दर रु० प्रति वर्ग मीटर) गैर वाणिज्यिक निर्माण की भूमि/सम्पत्ति आवासीय भवन दर (रु० प्रति वर्गमी०) मोहल्ल की सामान्य दर में स्थित लिन्टर पोश दुकान/ अन्य वाणिज्यिक टीनपोश प्रमुख मार्ग / मोहल्लों / राजस्व ग्रामों का नाम 1/ रुपये प्रति आवासीय फ्लैट रैस्टोरेन्ट/ प्रतिष्ठान राजस्व वर्गमीटर (सुपर एरिया कार्यालय ग्रामों दर रु० प्रति की वर्ग मीटर) श्रेणी 2 4 5 6 7 8 9 10 1 अजबपुर कलां 10000 24000 60000

			23				
27	लूनिया मौहल्ला	16000	30000	64000	58000	12000	10000
28	नेहरू नगर	16000	30000	64000	58000	12000	10000
29	गांधी ग्राम	16000	30000	64000	58000	12000	10000
30	शिवलोक कालोनी	16000	30000	64000	58000	12000	10000
31	देहराखास	16000	30000	64000	58000	12000	10000
32	लक्ष्मण चौक	16000	30000	64000	58000	12000	10000
33	वेस्ट पटेल नगर	16000	30000	64000	58000	12000	10000
34	ईस्ट पटेल नगर	16000	30000	64000	58000	12000	10000
35	गुरू रोड	16000	30000	64000	58000	12000	10000
36	सरस्वती सोनी मार्ग	16000	30000	64000	58000	12000	-
37	केशव रोड	16000	30000	64000	58000	12000	10000
38	पार्क रोड	16000	30000	64000	58000		10000
39	विचारानन्द मार्ग	16000	30000	64000	58000	12000	10000
40	पी०डी० टंडन रोड	16000	30000	64000	58000	12000	10000
41	नैशनल रोड	16000	30000	64000		12000	10000
42	मालवीय रोड	16000	30000	64000	58000	12000	10000
43	महन्त रोड	16000	30000	64000	58000	12000	10000
44	केशव विहार	16000	30000	64000	58000	12000	10000
45	काली मन्दिर एन्कलेव	16000	30000	64000	58000	12000	10000
46	शाम्भवी लोक	16000	30000		58000	12000	10000
47	वसंत विहार एन्कलेव	16000	30000	64000	58000	12000	10000
48	साई लोक	16000	30000	64000	58000	12000	10000
49	अशोक विहार	16000		64000	58000	12000	10000
50	जनकपुरी एन्कलेव	16000	30000	64000	58000	12000	10000
51	गढवाल कालोनी		30000	64000	58000	12000	10000
52	शिवालिकपुरम	16000	30000	64000	58000	12000	10000
53	प्रियदर्शनी एन्कलेव	16000	30000	64000	58000	12000	10000
54	The state of the s	16000	30000	64000	58000	12000	10000
54	ओल्ड सहस्त्रधारा रोड	16000	30000	64000	58000	12000	10000

(बीर सिंह बुदियाल) अपर जिलाधिकारी (वित एवं राजस्व) देहरादून





क्षरण सारणी									
कितने वर्ष पुराना निर्माण	सरण का गुजांक	कितने वर्ष पुराना निर्माण	साथ का गुजान	कितने वर्ष पुराना निर्माण	सरण का गुणाक	कितने दर्व पुराना निर्माण	शरण का गुणाक	कितने वर्ष पुराना निर्याण	सरम का दुगा
1 Yrs	0.990	21	0.809	41	0.662	61	0.541	81	0.443
2	0.980	22	0.801	42	0.655	62	0.536	82	0.438
3	0.970	23	0.793	43	0.649	63	0.530	83	0.434
4	0.960	24	0.785	44	0.642	64	0.525	84	0.429
5	0.950	25	0.777	45	0.636	65	0.518	85	0.425
6	0.941	26	0.770	46	0.629	66	0.515	86	0.421
7	0.932	27	0.762	47	0.623	67	0.509	87	0.417
8	0.927	28	0.754	48	0.617	68	0.504	88	0.412
9	0.913	29	0.747	49	0.611	69	0.499	89	0.408
10	0.904	30	0.739	50	0.605	70	0.494	90	0.404
11	0.890	31	0.731	51	0.598	71	0.489	91	0.400
12	0.880	32	0.724	52	0.592	72	0.484	92	0.396
13	0.870	33	0.717	53	0.587	73	0.480	93	0.392
14	0.808	34	0.710	54	0.581	74	0.475	94	0.388
15	0.860	35	0.703	55	0.575	75	0.470	95	0.384
16	0.851	36	0.696	56	0.569	76	0.465	96	0.381
17	0.842	37	0.689	57	0.563	77	0.461	97	0.377
18	0.834	38	0.682	58	0.558	78	0.456	98	0.373
19	0.826	39	0.675	59	0.552	79	0.452	99	0.369
20	0.817	40	0.668	60	0.547	80	0.447	100	0.366







ANNEXURE: VI- DECLARATION-CUM-UNDERTAKING

- a I am a citizen of India.
- b No employee or member of R.K Associates has any direct/ indirect interest in the property or become so interested at any time during a period of three years prior to my appointment as valuer or three years after the valuation of assets was conducted by me.
- c The information furnished in our valuation report dated 4/1/2022 is true and correct to the best of my knowledge and belief and we have made an impartial and true valuation of the property.
- d Our authorized Engineer/ surveyor Mr. Deepak Joshi have personally inspected the property on 28/12/2021 the work is not subcontracted to any other valuer and is carried out by us.
- e Valuation report is submitted in the format as prescribed by the Bank.
- f We have not been depanelled/ delisted by any other bank and in case any such depanelment by other banks during my empanelment with you, we will inform you within 3 days of such depanelment.
- g We have not been removed/ dismissed from service/employment earlier.
- h We have not been convicted of any offence and sentenced to a term of imprisonment.
- We have not been found guilty of misconduct in professional capacity.
- j I have not been declared to be unsound mind.
- k We are not undischarged bankrupt, or has not applied to be adjudicated as a bankrupt;
- We are not an undischarged insolvent.
- m I have not been levied a penalty under section 271J of Income-tax Act, 1961 (43 of 1961) and time limit for filing appeal before Commissioner of Income tax (Appeals) or Income-tax Appellate Tribunal, as the case may be has expired, or such penalty has been confirmed by Income-tax Appellate Tribunal, and five years have not elapsed after levy of such penalty.
- n I have not been convicted of an offence connected with any proceeding under the Income Tax Act 1961, Wealth Tax Act 1957 or Gift Tax Act 1958 and
- o Our PAN Card number/ GST number as applicable is AAHCR0845G/ 09AAHCR0845G1ZP
- p We undertake to keep you informed of any events or happenings which would make me ineligible for empanelment as a valuer.
- q We have not concealed or suppressed any material information, facts and records and I have made a complete and full disclosure.
- r We have read the Handbook on Policy, Standards and procedure for Real Estate Valuation, 2011 of the IBA and this report is in conformity to the "Standards" enshrined for valuation in the Part-B of the above handbook to the best of my ability.

M/S. KWALITY CONSTRUCTION



- s We have read the International Valuation Standards (IVS) and the report submitted to the Bank for the respective asset class is in conformity to the "Standards" as enshrined for valuation in the IVS in "General Standards" and "Asset Standards" as applicable.
- t I abide by the Model Code of Conduct for empanelment of valuer in the Bank.
- u I am registered under Section 34 AB of the Wealth Tax Act, 1957. (Strike off, if not applicable).
- v I am valuer registered with Insolvency & Bankruptcy Board of India (IBBI) (Strike off, if not applicable).
- w My CIBIL Score and credit worthiness is as per Bank's guidelines.
- x I am the proprietor / partner / authorized official of the firm / company, who is competent to sign this valuation report.
- y I will undertake the valuation work on receipt of Letter of Engagement generated from the system (i.e. LLMS/LOS) only.
- z Further, I hereby provide the following information.

S. No.	Particulars	Valuer	comment
1.	Background information of the asset	This is a residentia	I independent house
	being valued	located at address: Mu	inicipal No. 74, Khasra
			National Road, Laxman
		Chowk, Dehradun, Ut	tarkhand having total
			ds. / 194.16 sq.mtr. as
			ormation provided to us
		by the Bank/ client.	
2.	Purpose of valuation and appointing authority	Please refer to Page N	o.01 of the Report.
3.	Identity of the Valuer and any other	Survey Analyst: AE D	eepak Joshi
	experts involved in the valuation	Engineering Analyst:	
		Valuer/ Reviewer: (HC	
4.	Disclosure of valuer interest or conflict, if		e borrower or any kind of
	any	conflict of interest.	
5.	Date of appointment, valuation date and	Date of	25/12/2021
	date of report	Appointment:	20/4/2022
		Date of Survey: Valuation Date:	28/1/2022
	,	Date of Report:	4/1/2022 4/1/2022
6.	Inspections and/or investigations		Survey AE Deepak Joshi
0.	undertaken		that area on 28/12/2021.
			and identified by owner's
		representative Mrs. Div	
7.	Nature and sources of the information	Please refer to Page N	
	used or relied upon		
8.	Procedures adopted in carrying out the		d on the basis of 'Market
	valuation and valuation standards		Approach' and building
	followed		alculated on the basis of
9.	Restrictions on use of the report, if any	'Depreciated Replacem	Purpose/ Date/ Market &
٥.	restrictions on use of the report, if any		tuation prevailing in the
			end not to refer the
			prospective Value of the



		asset given in this report if any of these points are different from the one mentioned aforesaid in the Report. This report has been prepared for the purposes stated in the report and should not be relied upon for any other purpose. Our client is the only authorized user of this report and is restricted for the purpose indicated in the engagement letter. I/we do not take any responsibility for the unauthorized use of this report. During the course of the assignment we have relied upon various information, data, documents provided by Bank/ client in good faith. If at any point of time in future it comes to knowledge that the information given to us is untrue, fabricated, misrepresented then the use of this report at very moment will become null & void. This report only contains general assessment & opinion on the indicative, estimated Market Value of the property for which Bank has asked to conduct the Valuation and found as per the information given in the copy of documents, information, data provided to us and/ or confirmed by the owner/ owner representative to us at site which has been relied upon in good faith. It doesn't contain any other recommendations of any sort including but not limited to express of any opinion on the suitability or otherwise of entering into any transaction with the borrower.
10.	Major factors that were taken into account during the valuation	Please refer to Page No. 4-8 of the Report.
11.	Major factors that were not taken into account during the valuation	NA
12.	Caveats, limitations and disclaimers to the extent they explain or elucidate the limitations faced by valuer, which shall not be for the purpose of limiting his responsibility for the valuation report.	Please see attached Annexure.

Date: 4/1/2022

Place: Noida

Signature

(Authorized Person of R.K Associates Valuers & Techno Engg. Consultants (P) Ltd.)



ANNEXURE: VII- MODEL CODE OF CONDUCT FOR VALUERS

Integrity and Fairness

- 1. A valuer shall, in the conduct of his/its business, follow high standards of integrity and fairness in all his/its dealings with his/its clients and other valuers.
- 2. A valuer shall maintain integrity by being honest, straightforward, and forthright in all professional relationships.
- 3. A valuer shall endeavour to ensure that he/it provides true and adequate information and shall not misrepresent any facts or situations.
- 4. A valuer shall refrain from being involved in any action that would bring disrepute to the profession.
- 5. A valuer shall keep public interest foremost while delivering his services.

Professional Competence and Due Care

- 6. A valuer shall render at all times high standards of service, exercise due diligence, ensure proper care and exercise independent professional judgment.
- 7. A valuer shall carry out professional services in accordance with the relevant technical and professional standards that may be specified from time to time.
- 8. A valuer shall continuously maintain professional knowledge and skill to provide competent professional service based on up-to-date developments in practice, prevailing regulations/guidelines and techniques.
- 9. In the preparation of a valuation report, the valuer shall not disclaim liability for his/its expertise or deny his/its duty of care, except to the extent that the assumptions are based on statements of fact provided by the company or its auditors or consultants or information available in public domain and not generated by the valuer.
- 10.A valuer shall not carry out any instruction of the client insofar as they are incompatible with the requirements of integrity, objectivity and independence.
- 11.A valuer shall clearly state to his client the services that he would be competent to provide and the services for which he would be relying on other valuers or professionals or for which the client can have a separate arrangement with other valuers.

Independence and Disclosure of Interest

- 12.A valuer shall act with objectivity in his/its professional dealings by ensuring that his/its decisions are made without the presence of any bias, conflict of interest, coercion, or undue influence of any party, whether directly connected to the valuation assignment or not.
- 13.A valuer shall not take up an assignment if he/it or any of his/its relatives or associates is not independent in terms of association to the company.
- 14. A valuer shall maintain complete independence in his/its professional relationships and shall conduct the valuation independent of external influences.
- 15.A valuer shall wherever necessary disclose to the clients, possible sources of conflicts of duties and interests, while providing unbiased services.
- 16. A valuer shall not deal in securities of any subject company after any time when he/it first becomes aware of the possibility of his/its association with the valuation, and in accordance with the Securities and Exchange Board of India (Prohibition of Insider)

FILE NO.: VIS (2021-22)-PL813-712-903 Valuation TOR is available at www.rkassociates.org

M/S. KWALITY CONSTRUCTION



Trading) Regulations, 2015 or till the time the valuation report becomes public, whichever is earlier.

- 17. A valuer shall not indulge in "mandate snatching or offering "convenience valuations" in order to cater to a company or client's needs.
- 18. As an independent valuer, the valuer shall not charge success fee.
- 19. In any fairness opinion or independent expert opinion submitted by a valuer, if there has been a prior engagement in an unconnected transaction, the valuer shall declare the association with the company during the last five years.

Confidentiality

20. A valuer shall not use or divulge to other clients or any other party any confidential information about the subject company, which has come to his/its knowledge without proper and specific authority or unless there is a legal or professional right or duty to disclose.

Information Management

- 21. A valuer shall ensure that he/ it maintains written contemporaneous records for any decision taken, the reasons for taking the decision, and the information and evidence in support of such decision. This shall be maintained so as to sufficiently enable a reasonable person to take a view on the appropriateness of his/its decisions and actions.
- 22. A valuer shall appear, co-operate and be available for inspections and investigations carried out by the authority, any person authorised by the authority, the registered valuers organization with which he/it is registered or any other statutory regulatory body.
- 23.A valuer shall provide all information and records as may be required by the authority, the Tribunal, Appellate Tribunal, the registered valuers organization with which he/it is registered, or any other statutory regulatory body.
- 24. A valuer while respecting the confidentiality of information acquired during the course of performing professional services, shall maintain proper working papers for a period of three years or such longer period as required in its contract for a specific valuation, for production before a regulatory authority or for a peer review. In the event of a pending case before the Tribunal or Appellate Tribunal, the record shall be maintained till the disposal of the case.

Gifts and hospitality.

- 25. A valuer or his/its relative shall not accept gifts or hospitality which undermines or affects his independence as a valuer.
 - Explanation: For the purposes of this code the term 'relative' shall have the same meaning as defined in clause (77) of Section 2 of the Companies Act, 2013 (18 of 2013).
- 26. A valuer shall not offer gifts or hospitality or a financial or any other advantage to a public servant or any other person with a view to obtain or retain work for himself/ itself, or to obtain or retain an advantage in the conduct of profession for himself/ itself.

Remuneration and Costs.



- 27. A valuer shall provide services for remuneration which is charged in a transparent manner, is a reasonable reflection of the work necessarily and properly undertaken, and is not inconsistent with the applicable rules.
- 28. A valuer shall not accept any fees or charges other than those which are disclosed in a written contract with the person to whom he would be rendering service.

Occupation, employability and restrictions.

- 29. A valuer shall refrain from accepting too many assignments, if he/it is unlikely to be able to devote adequate time to each of his/ its assignments.
- 30. A valuer shall not conduct business which in the opinion of the authority or the registered valuer organisation discredits the profession.

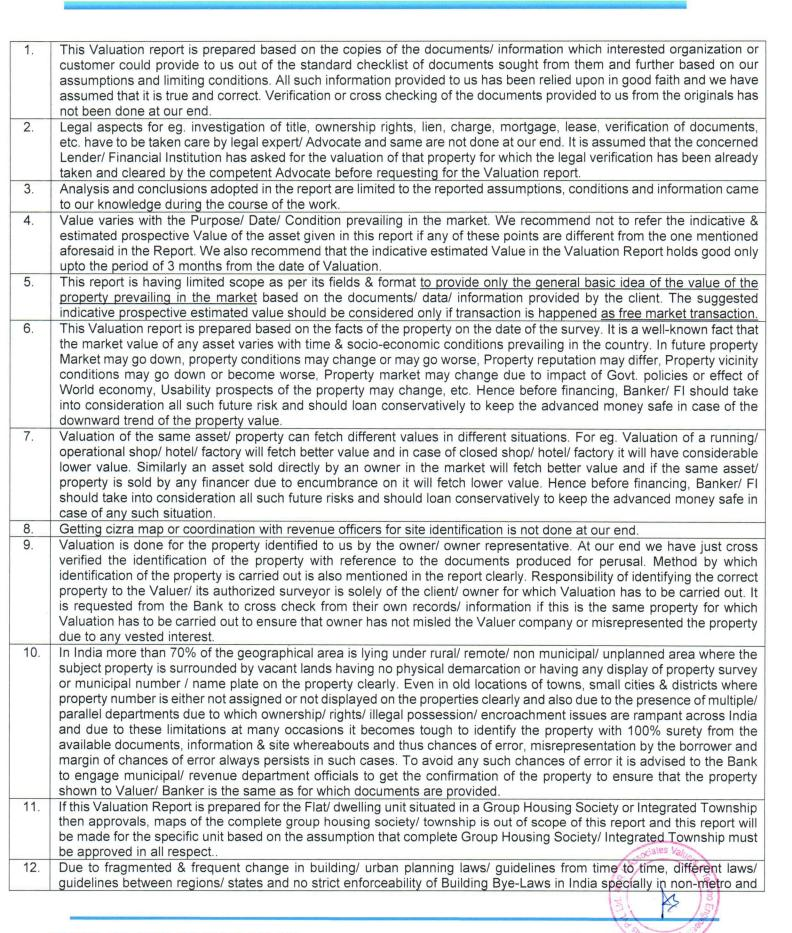
Miscellaneous

- 31.A valuer shall refrain from undertaking to review the work of another valuer of the same client except under written orders from the bank or housing finance institutions and with knowledge of the concerned valuer.
- 32. A valuer shall follow this code as amended or revised from time to time

Signature of the Valuer:
Name of the Valuer: R.K Associates Valuers & Techno Engg. Consultants (P) Ltd.
Address of the Valuer: D-39, Sector-2, Noida-201301
Date: 4/1/2022
Place: Noida
A sociales Value, and a social



ENCLOSURE: VI - VALUER'S REMARKS



M/S. KWALITY CONSTRUCTION



	M/S. KWALITI CONSTRUCTION
	scale b & c cities & Industrial areas, property owners many times extend or make changes in the covered area/ layout from the approved/ applicable limits. There are also situations where properties are decades old when there was no formal Building Bye-Laws applicable when the construction must have been done. Due to such discrete/ unplanned development in many regions sometimes it becomes tough to determine the exact lawful situation on ground for the Valuer. In case nothing specific is noted on the covered built-up area considered in the Valuation Report, the covered area present on the site as per site survey will be considered in the Valuation.
13.	Valuation is a subjective field and opinion may differ from consultant to consultant. To check the right opinion, it is important to evaluate the methodology adopted and various data point/ information/ factors/ assumption considered by the consultant which became the basis for the Valuation report before reaching to any conclusion.
14.	Value analysis of any asset cannot be regarded as an exact science and the conclusions arrived at in many cases will, of necessity, be subjective and dependent on the exercise of individual judgment. Given the same set of facts and using the same assumptions, expert opinions may differ due to the number of separate judgment decisions, which have to be made. Therefore, there can be no standard formula to establish an indisputable exchange ratio. In the event of a transaction, the actual transaction value achieved may be higher or lower than our indicative analysis of value depending upon the circumstances of the transaction. The knowledge, negotiability and motivations of the buyers and sellers and the applicability of a discount or premium for control will also affect actual price achieved. Accordingly, our indicative analysis of value will not necessarily be the price at which any agreement proceeds. The final transaction price is something on which the parties themselves have to agree. However our Valuation analysis can definitely help the stakeholders to make them informed and wise decision about the Value of the asset and can help in facilitating the arm's length transaction.
15.	This report is prepared on the RKA V-L1 (Basic) Valuation format as per the client requirement and scope of work. This report is having limited scope as per its fields & format to provide only the general estimated & indicative basic idea of the value of the property prevailing in the market based on the information provided by the client. No detailed analysis, audit or verification has been carried out of the subject property.
16.	This is just an opinion report and doesn't hold any binding on anyone. It is requested from the concerned Client/ Bank/ Financial Institution which is using this report for mortgaging the property that they should consider all the different associated relevant & related factors & risks before taking any business decision based on the content of this report.
17.	All Pages of the report including annexures are signed and stamped from our office. In case any paper in the report is without stamp & signature then this should not be considered a valid paper issued from this office.
18.	Defect Liability Period is <u>30 DAYS</u> . We request the concerned authorized reader of this report to check the contents, data and calculations in the report within this period and intimate us in writing if any corrections are required or in case of any other concern with the contents or opinion mentioned in the report. Corrections only related to typographical, calculation, spelling mistakes will be entertained within the defect liability period. No request for any illegitimate value revision, date change or any other change will be entertained other than the one mentioned above.
19.	R.K Associates encourages its customers to give feedback or inform concerns over its services through proper channel at valuers@rkassociates.org in writing within 30 days of report delivery. After this period no concern/ complaint/ proceedings in connection with the Valuation Services can be entertained due to possible change in situation and condition of the property.
20.	Our Data retention policy is of ONE YEAR . After this period we remove all the concerned records related to the assignment from our repository. No clarification or query can be answered after this period due to unavailability of the data.
21.	This Valuation report is governed by our (1) Internal Policies, Processes & Standard Operating Procedures, (2) R.K Associates Quality Policy, (3) Valuation & Survey Best Practices Guidelines formulated by management of R.K Associates, (4) Information input given to us by the customer and (4) Information/ Data/ Facts given to us by our field/ office technical team. Management of R.K Associates never gives acceptance to any unethical or unprofessional practice which may affect fair, correct & impartial assessment and which is against any prevailing law. In case of any indication of any negligence, default, incorrect, misleading, misrepresentation or distortion of facts in the report then it is the responsibility of the user of this report to immediately or atleast within the defect liability period bring all such act into notice of R.K Associates management so that corrective measures can be taken instantly.
22.	R.K Associates never releases any report doing alterations or modifications by pen. In case any information/ figure of this report is found altered with pen then this report will automatically become null & void.

