REPORT FORMAT: V-L1 (Basic) | Version: 8.0_2019

FILE NO. RKA/FY19-20/MUM-56

DATED:07/10/2019

VALUATION ASSESSMENT

OF

RESIDENTIAL FLAT

SITUATED AT

FLAT NO. 301, THIRD FLOOR, SUNDER RATAN RAJ, PLOT NO. A-23, SILICON CITY, VILLAGE NIHALPUR MUNDI, INDORE

OWNER/S

M/S. OLYMPIAN INVESTORS & TRADERS PVT. LTD.

A/C: M/S. NEO CORP INTERNATIONAL LTD.

REPORT PREPARED FOR SBI, SAM-1, CUFFE PARADE, MUMBAI


**Important - In case of any query/ issue/ concern or escalation you may please contact Incident Manager @ valuers@rkassociates.org. We will appreciate your feedback in order to improve our services.

 $\textit{Valuation TOR is available at } \underline{\textit{www.rkassociates.org}} \textit{ for reference.}$

NOTE: As per IBA Guidelines please provide your feedback on the report within 15 days of its submission after which report will be considered to be correct.



ASSET/ PROPERTY UNDER VALUATION



SITUATED AT

FLAT NO. 301, THIRD FLOOR, SUNDER RATAN RAJ, PLOT NO. A-23, SILICON CITY, VILLAGE NIHALPUR MUNDI, INDORE

FILE NO.: RKA/FY19-20/MUM-56 Valuation TOR is available at www.rkassociates.org

M/S. NEO CORP INTERNATIONAL LTD.



VALUATION ASSESSMENT AS PER SBI FORMAT

Name & Address of Branch:	SBI, SAM-1, Cuffe Parade, Mumbai
Name of Customer (s)/ Borrower Unit	M/s. Neo Corp International Ltd.

4)				
1.	Name of the owners		Customer Details Evestors & Traders P	v4 4al			
i.		, ,	ivestors & Traders P	vt. Lta.			
ii.	Application No.	NA					
2.			Property Details				
i.	Address		lat No.301, Third Floor, Sunder Ratan Raj, Plot No. A-23, Silicon City, Village				
::	No subset Lore describe	Nihalpur Mundi, Ir Near- HDFC Bank					
ii. iii.	Nearby Landmark Google Map						
III.	Google Map	Enclosed with th		-0.40144 OIIE			
is /	Independent access to the		RL: 22°38'39.5"N 75 t access is available	5°4941.0 E			
iv.	Independent access to the property	·	it access is available				
V.	Type of ownership	Company owned					
vi.	Constitution of the Property	Free Hold					
vii.	Is the property merged or	·	ndent singly bounded	property			
	colluded with any other property	Comments: None					
3.	Document Details	Status	Name of Approvi	na Auth	Δ	pproval No.	
Э. İ.	Layout Plan	Available as per	Gram Panchayat	_		NA	
	,	TIR	Mundi	•			
ii.	Building plan	Available as per TIR	Gram Panchayat Mundi	anchayat Nihalpur Mundi		NA	
iii.	Construction Permission	Available as per	Gram Panchayat	Nihalpur	NA		
		TIR	Mundi				
iv.	Legal Documents	Only copy of	NA N		IA	NA	
4.		TIR provided	│ I Details of the Pro	norty			
4.		Directions	As per Sale De		Actu	ıal found at Site	
		North	Plot No. A-24		Plot No. A-24		
i.	Adjoining Properties	South	Plot No. A		Plot No. A-22		
	· · · · · · · · · · · · · · · · · · ·	East	Passage/ Fla		Passage/ Flat-304		
		West	Plot No. A-		Plot No. A-05		
ii.	Are Boundaries matched	Yes					
iii.	Plot demarcation	NA					
iv.	Approved land Use	Residential as per	r property documents				
٧.	Type of Property	Residential Apartr	ment in multistoried				
vi.	No. of bed rooms Livir	g/ Dining area	Toilets	Kitch	en	Other rooms	
	02	01	02	01		NA	
vii.	Total no. of floors of the property	Stilt + 4 Floors					
viii.	Floor on which the property	3 rd floor					
	is located						
ix.	Approx. age of the property	Apprx 8 years					
Χ.	Residual age of the property		ars subject to proper a				
xi.	Type of structure		r, beam, column struc	ture on RCC	slab		
xii.	Condition of the Structure	Average					
xiii.	Finishing of the building	Average					
5.			upancy/ Possession				
i.	Property presently possessed/ occupied by Cannot comment since subject property is locked						

FILE NO.: RKA/FY19-20/MUM-56 Valuation TOR is available at www.rkassociates.org

M/S. NEO CORP INTERNATIONAL LTD.



ii.	Status of Tenure		NA	
iii.	No. of years of occupancy		NA	
iv.	Relationship of tenant or owner		NA	
6.	Stage of Construction		Constructed proper	ty in use
	If under construction then exten	t of completion	NA	
7.		Violati	on in the property	
	i. Violation if any observed	ii. Nature and e	xtent of violation	iii. Any other negativity, defect or drawback in the property
	Cannot comment since copy of approved building plans/map not provided to us	approved buildi	ent since copy of ng plans/map not ed to us	NA

8.		A	REA DETAILS OF THE PROPE	RTY		
i.	Land area (as per documents/ site survey, whichever is less)					
		(Not cons	sidered since this is a Built-up Dwelling	·		
	Area as per documents		Area as per site survey Area considered for Valuati			
	NA		NA NA			
	Area adopted on the basis of	Not Ap	Not Applicable since subject property is a residential flat in a S+4 storied building			
	Remarks & Observations	Area measurements considered in the Valuation Report pertaining to Land is adopted from relevant documents produced to us or actual site measurement, whichever is less. All area measurements are on approximate basis only. Verification of the area measurement of the property is done based on sample random checking only. Area of the large land parcels of more than 2500 sq.mtr or of uneven shape, is taken as per property documents which has been relied upon.				
ii.		Co	onstructed Super Area (As per IS 386	1-1966)		
	Area as per documents		Area as per site survey	Area considered for Valuation		
	1120 sq.ft		NA	1120 sq.ft		
	Area adopted on the basis of	TIR				
	Remarks & Observations	Area measurements considered in the Valuation Report pertaining to Building is adopted from relevant documents produced to us or actual site measurement, whichever is less. All area measurements are on approximate basis only. Verification of the area measurement of the property is done based on sample random checking only.				

9.	VALUATION ASSESSMENT							
A.	ASSESSMENT FACTORS							
i.	Valuation Type	Built-up unit value (se dwelling unit)	old-purchased as a se	perate	Residential	flat Value		
ii.	Scope of the Valuation	• • • • • • • • • • • • • • • • • • • •	n on the assessmen to us by the owner o					
iii.	Property Use factor		nt Use lential			Best Use lential		
iv.	Legality Aspect Factor	Assumed to be positive as per copy of documents & information produced to us. However Legal aspects of the property are out-of-scope of the Valuation Services. Verification of authenticity of documents from originals or cross checking from any Govt. deptt. have to be taken care by Legal expert/ Advocate.						
V.	Land Physical factors	Shape	Size		_evel	Frontage to depth ratio		
		Not Applicable	Not Applicable		pplicable	Not Applicable		
vi.	Property location category factor	City Locality Property location Floor Level Categorization Categorization				Floor Level		
		Scale-B City	Average	1	Vone	In between 1st to		

FILE NO.: RKA/FY19-20/MUM-56 Valuation TOR is available at www.rkassociates.org



		Urban developing	N	lone	None	4th Floor
					None	
		Property Facing	East Fac			
vii.	Any New Development in surrounding area	Other developmen	t	None		
viii.	Any specific advantage/	No		1		
	drawback in the property	N				
ix.	Property overall usability Factor	Normal				
Х.	Comment on Property Saleability Outlook	Easily sellable				
xi.	Comment on Demand & Supply in the Market	Good demand of suc				
xii.	Any other aspect which has relevance on the value or marketability of the property	circumstances & situ factory will fetch bet considerable lower warket through free asset/ property is so value. Hence before future risks while fina. This Valuation reposituation on the date asset varies with time property market may property reputation reporty worse, property market may property reputation reports as the conomy, usability financing, Banker/	me asset uations. For ter value. Sind market tracel by an effinancing. The surfaction of the surfacti	property or eg. Valuand in cas nilarly an a cansaction the property of the pro	can fetch different variation of a running/ ope of closed shop/ hotesset sold directly by a nen it will fetch better value to encumbrance of the should take into conditions prevailing in conditions may change vicinity conditions may change, consideration all su	erational shop/ hotel/ el/ factory it will have in owner in the open value and if the same on it, will fetch lower onsideration all such e property & market e market value of any the country. In future ge or may go worse, go down or become sies or effect of World etc. Hence before
xiii.	Sale transaction method assumed			•	th wherein the parties	
xiv.	Best Sale procedure to realize maximum Value	Free market transa	ction at a	arm's leng	th wherein the parties udently and without a	s, after full market
XV.	Methodology/ Basis of	Govt. Guideline Val				,
	Valuation	Market Value: Market				
		Valuation of the asset	et is done based of initions p	as found or n the Valu rescribed b		
		made from our side properties in the sul	represen bject area	ting ourselv and there	gnificant discreet local ves as both buyer and after based on this inf n judiciously taken co	I seller for the similar ormation and various
		secondary/ tertiary if from the local peop postings which are	informatio le, propei relied up	n collected rty consulta on. No wri	ket rates are based or during market survey ints, recent deals, der tten record is general formation has to be reli	v in the subject area mand-supply, internet lly available for such

M/S. NEO CORP INTERNATIONAL LTD.



Market Rates are rationally adopted based on the facts of the property that came to our knowledge during the course of the assignment considering many factors like nature of the property, size, location, approach, market situation and trends.

The indicative value has been suggested based on the prevailing market rates that came to our knowledge during secondary & tertiary market researches and does not split into formal & informal payment components.

Secondary/ Tertiary costs related to asset transaction like Stamp Duty, Registration charges, Brokerage, Bank interest, selling cost, marketing cost, etc. pertaining to the sale/ purchase of this property are not considered while assessing the indicative estimated Market Value.

This report includes both, Govt. Guideline Value and Indicative Estimated Prospective Fair Market Value. As per the current market practice, in most of the cases, formal transaction takes place for an amount less than the actual transaction amount and rest of the payment is normally done informally.

Construction rates are adopted based on the present market replacement cost of construction and calculating applicable depreciation & deterioration factor as per its existing condition & specifications based on only visual observation of the structure. No structural, physical tests have been carried out in respect of it.

Construction rates are adopted based on the plinth area rates prevailing in the market for the structure as a whole and not based on item wise estimation or Bills of Quantity method.

The condition assessment and the estimation of the residual economic life of the structure is only based on the visual observations and appearance found during the site survey. We have not carried out any structural design or stability study; nor carried out any physical tests to assess structural integrity & strength.

Sale transaction method of the asset is assumed as free market transaction while assessing Indicative & Estimated Fair Prospective Market Value of the asset.

Any kind of unpaid statutory, utilities, lease, interest or any other pecuniary dues on the asset has not been factored in the Valuation.

This Valuation is conducted based on the macro analysis of the asset/ property considering it in totality and not based on the micro, component or item wise analysis. Analysis done is a general assessment and is not investigative in nature.

Fair Market Value* suggested by the competent Valuer is that prospective estimated amount in his expert & prudent opinion of the subject asset/ property without any prejudice after he has carefully & exhaustively evaluated the facts & information came in front of him related to the subject asset at which the subject asset/ property should be exchanged between a willing buyer and willing seller at an arm's length transaction in an open & unrestricted market, after proper marketing, wherein the parties, each acted knowledgeably, prudently and without any compulsion on the date of the Valuation.

Forced, under compulsion & constraint, obligatory sales transactions data doesn't indicate the Fair Market Value.

Realizable Value^ is the minimum prospective estimated value of the property which it may be able to realize at the time of actual property transaction factoring in the potential prospects of deep negotiations carried out between the buyer & seller for ultimately finalizing the transaction across the table. Realizable value may be 10-20%

M/S. NEO CORP INTERNATIONAL LTD.



less than the Fair Market Value depending on the various salability prospects of the subject property and the needs of the buyer & the seller.

Forced/ Distress Sale Value* is the value when the property has to be sold due to any compulsion or constraint like financial encumbrances, dispute, as a part of a recovery process, any defect in the property, legal issues or any such condition or situation. In this type of sale, minimum fetch value is assessed which can be 25-40% less than the estimated Fair Market Value based on the nature, size & salability prospects of the property. In this type of sale, negotiation power of the buyer is always more than the seller and eagerness & pressure of selling the property is more than buying it. Therefore the Forced/ Distress Sale Value will always fetch significantly less value compare to the estimated Fair Market Value.

Liquidation Value is the amount that would be realized when an asset or group of assets are sold on a piecemeal basis that is without consideration of benefits (or detriments) associated with a going-concern business. Liquidation value can be either in an orderly transaction with a typical marketing period or in a forced transaction with a shortened marketing period.

Difference between Cost, Price & Value: Generally these words are used and understood synonymously. However in reality each of these has a completely different meaning, premise and also having different definitions in the professional & legal terms. Therefore to avoid confusion, it is our professional responsibility to describe the definitions of these words to avoid ambiguity & confusion in the minds of the user of this report.

The **Cost** of an asset represents the actual amount spend in the construction/ actual creation of the asset.

The **Price** is the amount paid for the procurement of the same asset.

The **Value** is defined as the present worth of future rights in the property/ asset and depends to a great extent on combination of various factors such as demand and supply, market situation, purpose, situation & needs of the buyer & seller, saleability outlook, usability factor, market perception & reputation. needs of the buyer & seller, saleability outlook, usability factor, market perception & reputation.

Therefore in actual for the same asset/ property, cost, price & value remain different

since these terms have different usage & meaning.

xvi. References on prevailing market Rate/ Price trend of the property and Details of the sources from where the information is gathered (from property search sites & local information)

1.	Name:	Mr. Ravinder Kumar
	Contact No.:	9584940326
	Nature of reference:	Property Consultant
	Size of the Property:	-
	Location:	Silicon City
	Rates/ Price informed:	Approx. Rs. 1800 per sq.ft to Rs. 2200 per sq.ft
	Any other details/	Mostly flats are for rental purpose since they fetch
	Discussion held:	good rent, also due to availability of lots of students.
2.	Name:	Mr. Sanjay Singh
	Contact No.:	8739923797
	Nature of reference:	Property Consultant
	Size of the Property:	2BHK Flat
	Location:	Silicon City
	Rates/ Price informed:	Approx. Rs. 1800 per sq.ft to Rs. 2200 per sq.ft
	Any other details/	As per verbal conversation with him he reported that
	Discussion held:	due to lots of students in the area flats fetch good
		rents.
3.	Name:	Mr. Abhishek
	Contact No.:	9926794250

M/S. NEO CORP INTERNATIONAL LTD.



			Nature of reference:	Property Consultant
			Size of the Property:	750 sq.ft & 960 sq.ft
			Location:	Silicon City
			Rates/ Price informed:	750 sq.ft @ 16 Lakhs
				960 sq.ft @ 19 Lakhs
			Any other details/	-
			Discussion held:	
	NOTE: The given information a		, ,	,
xvii.	Adopted Rates Justification			all the factors and also that the above rates are
				iew that market rate for the subject property would be
				nd that is reasonable in our point of view keeping in view
			•	naintained and the lift was also not working at the time of
		the	survey.	

	that this building is not well maintained and the lift was also not working at the time of the survey.					
	1 170 0	-·· <i>y</i> ·				
B.		VALUATION CAL	CULATION			
a.		GUIDELINE/ CIRC	LE VALUE			
i.	Land Value (Not considered since this is a built-up unit valuation)	Total Land Area considered as per documents/ site survey (whichever is less)	Prevailing Rang	-	Rates adopted (considering all characteristics& assessment factors of the property)	
		NA	NA	1	NA	
	Total Land Value (a)			IA .		
	7 0 101 2 101 101 (0)			Α		
				unit value		
		Structure Type	Construction		Age Factor	
		RCC framed pillar,	Class C cor		5-10 years old	
	Built-up Dwelling Unit Value	beam, column	(Simple/ A	verage)	construction	
ii.		structure on RCC slab	Poto od	ontod	Super Area	
".		Rate range	Rate ad	optea	Super Area	
		Rs.25,000/- per sq.mtr	Rs.25,000/-	per sq.mtr	1120 sq. ft / 104.05 sq. mtr	
	Total Construction Estimated	Rs.2	25,000/- per sq.	mtr X 104.0	5 sq.mtr	
	Depreciated Replacement Value (b)	Rs. 26,01,250/-				
iii.	TOTAL GUIDELINE/ CIRCLE RATE VALUE: (a+b)		Rs. 26,	01,250/-		
	, ,					
b.	INDICATIVE E	ESTIMATED PROSPEC	CTIVE FAIR IV	IARKET V	ALUE	
		Total Land Area	Prevailing	Rates	Rate adopted	
	Lond Volum (Not consistent discon-	considered as per	Rang	ge	(considering all characteristics&	
i.	Land Value (Not considered since this is a built-up unit valuation)	documents/ site			assessment factors of the property)	
	this is a bant-up and valuation)	survey (whichever is less)			, , , ,	
		NA	NA		NA	
	Total Land Value (a)	NA				
				A		
		Structure Type	Construction	unit value	Structure Condition	
ii.		Structure Type RCC framed pillar,	Class C cor			
	Built up Dwelling Unit Value	beam, column			Average	
	Built-up Dwelling Unit Value	structure on RCC slab	(Simple/ A	verage)		
		Age Facto	r		Super Area	
		5-10 years old cor		1120) sq.ft / 104.05 sq.mtr	
	L			i		

FILE NO.: RKA/FY19-20/MUM-56 Valuation TOR is available at www.rkassociates.org



		Rate range	Rate adopted
		Rs.1,800- Rs.2,200 per	-
	Total Built-up Dwelling Unit		900/- per sq.ft X 1,120 sq.ft
	Value Value (b)		Rs.21,28,000/-
iii.	Add extra for Architectural aesthet improvements (c) (add lump sum cost)	NA NA	
iv.	Add extra for fittings & fixtures (d) (doors, windows, wood work, cupboards, modifittings)	ular kitchen, electrical/ sanitary	NA
V.	Add extra for services(e) (water, electricity, sewerage, main gate, bound		NA
vi.		OTAL VALUE: (a+b+c+d+e)	Rs.21,28,000/-
vii.	Additional Premium if any		NA
	Details/ Justification		l NIA
viii.	Deductions charged if any Details/ Justification		NA .
ix.	TOTAL INDICATIVE ESTIN	NATED PROSPECTIVE FAIR ARKET VALUE*: (vi+vii+viii)	Rs.21,28,000/-
X.		ROUND OFF	Rs.21,28,000/-
xi.		IN WORDS	· ·
			Thousand only
xii.	EXPECTED REALIZABLE/ FET	,	
xiii.	EXPECTED FORCED/ DISTRE	less)	
xiv.		HE INSURANCE PURPOSE	, ,
XV.	Justification for more than 20% difference in Market & Circle Rate	theoretical internal policy and	by the District administration as per their own district Market rates are adopted based on current which is explained clearly in Valuation Assessment
xvi.	Concluding comments & Disclosures if any	documents provided to released on October 7th, 2. This flat was locked at away. 3. This Valuation report is information which interest of the standard checklist on our assumptions and us has been relied upon in correct. 4. Legal aspects for eg. in mortgage, lease, verificati care by legal experts/ Adv 5. This report only contain knowledge during cours recommendations. 6. This report is prepared for	prepared based on the copies of the documents, ted organization or customer could provide to us out of documents sought from them and further based limiting conditions. All such information provided to in good faith and we have assumed that it is true and twestigation of title, ownership rights, lien, charge, tion of documents from originals, etc. has to be taken

10.	ASSUMPTIONS REMARKS LIMITING CONDITIONS
i.	Qualification in TIR/Mitigation Suggested, if any: No
ii.	Is property SARFAESI compliant: Yes
iii.	Whether property belongs to social infrastructure like hospital, school, old age home etc.: No
iv.	Whether entire piece of land on which the unit is set up / property is situated has been mortgaged or to be
	mortgaged: Already Mortgaged

M/S. NEO CORP INTERNATIONAL LTD.



V.	Details of last two transactions in the locality/area to be provided, if available: <i>Information couldn't be found</i> .					
vi.	Any other aspect which has relevance on the value or marketability of the property: This report is prepared following					
	our standard operating procedures & best practices, limitations, conditions, remarks, Important Notes, Valuation					
	TOR.					
	a. This Valuation report is prepared based on the copies of the documents/ information which interested					
	organization or customer could provide to us out of the standard checklist of documents sought from them and					
	further based on our assumptions and limiting conditions. All such information provided to us has been relied					
	upon in good faith and we have assumed that it is true and correct. Verification or cross checking of the copy of					
	the documents provided to us from the originals has not been done at our end.					
	b. Legal aspects for eg. investigation of title, ownership rights, lien, charge, mortgage, lease, etc. are not					
	considered in this report. It is assumed and taken into account that the concerned Bank/ Financial Institution					
	has got the legal verification cleared by the competent Advocate while requesting for the Valuation report.					
	c. Value varies with the Purpose/ Date/ Condition prevailing in the market. We recommend not to refer the Value					
	of the asset given in this report if any of these points are different from the one mentioned aforesaid in the					
	Report. We also recommend that the indicative estimated Value in the Valuation Report holds good only upto					
	the period of 3 months from the date of Valuation.					

11.			DECLARATION	
	i. The property was inspected by our	authorize	d surveyor on 17 June 2019 by name AE Ayush Kเ	ımar & AE Gaurav
	•	•	tative from outside only since subject property is lo	cked.
			direct interest in the above property.	
	iii. The information furnished herein isiv. We have submitted Valuation report		correct to the best of our knowledge.	
			gineering team on the request from SBI, SAM-1 C	uffe Parade
	Mumbai.	y our En	ginooning toain on the request from 321, 37th 1	ano i araao,
12.	Name & Address of Valuer company	M/s R.Ł	K. Associates Valuers & Techno Engineering Cor	nsultants Pvt. Ltd.
		G-183,	Preet Vihar, Delhi-110092	
13.	Enclosed Documents	S.No.	Documents	No. of Pages
		i.	General Details	02
		ii.	Screenshot of the price trend references of the	02
			similar related properties available on public	
		iii.	domain Google Map	01
		iv.	Photographs	03
			Copy of Circle Rate	01
		v. vi.	Survey Summary Sheet	02
			,	_
		vii.	Valuer's Remark	02
		viii.	Copy of relevant papers from the property documents referred in the Valuation	02
14.	Total Number of Pages in the	26		
45	Report with Enclosures			
15.	Engineering Team worked on the report		YED BY: AE Ayush Kumar &	
	Toport	AE Gau	rav Sharma	
		DDEDA	RED BY: AE Saksham Singhal	
		FREFAI	RED B1. AL Saksilalli Siligilal	
		REVIEW	VED BY: HOD Valuations	

R.K ASSOCIATES IMPORTANT NOTES: ANNEXURE - I

FILE NO.: RKA/FY19-20/MUM-56 Valuation TOR is available at www.rkassociates.org

M/S. NEO CORP INTERNATIONAL LTD.



<u>DEFECT LIABILITY PERIOD</u> - In case of any query/ issue or escalation you may please contact Incident Manager by writing at valuers @rkassociates.org. We try our level best to ensure maximum accuracy in the Calculations done, Rates adopted and various other data points & information mentioned in the report but still can't rule out typing, human errors or any other mistakes. In case you find any mistake, variation, discrepancy or inaccuracy in any data point of the report, please help us by bringing all such points into our notice in writing at <u>valuers @rkassociates.org</u> within 30 days of the report delivery, to get these rectified timely, failing which R.K Associates won't be held responsible for any inaccuracy in any manner. Also if we will not hear back anything from you within 30 days, we will assume that report is correct in all respect and no further claim of any sort will be entertained thereafter. We would welcome and appreciate your feedback & suggestions in order to improve our services.

Our **DATA RETENTION POLICY** is of **ONE YEAR**. After this period we remove all the concerned records related to the assignment from our repository. No clarification or query can be answered after this period due to unavailability of the data.

<u>COPYRIGHT FORMAT</u> - This report is prepared on the copyright format of R.K Associates to serve our clients in the best possible way. Legally no one can copy or distribute this format without prior approval from R.K Associates. It is meant only for the organization as mentioned on the cover page of this report. Distribution or use of this format other than R.K Associates will be seen as unlawful act and necessary legal action can be taken against the defaulters.

IF REPORT IS USED FOR BANK/ FIS

NOTE: As per IBA Guidelines in case the valuation report submitted by the valuer is not in order, the banks / Fls shall bring the same to the notice of the valuer within 15 days of submission for rectification and resubmission. In case no such communication is received, it shall be presumed that the valuation report has been accepted.

At our end we have not verified the authenticity of any documents provided to us. Bank is advised to verify the genuineness of the property documents before taking any credit decision.

		GENERAL DETAILS
1.	Report prepared for	Bank
2.	Name & Address of the Organization	SBI, SAM-1, Cuffe Parade, Mumbai



 Name of Borrower Credit Analyst Mr. Joseph Sebastian (9819710751) Type of Loan Business Loan now NPA Ac Report Format V-L1 (Basic) Version: 8.0_2019 Date of Valuation October 2019 Date of Survey Type of the Property Type of Survey Type of Survey Only photographs taken (No sample measurement ver couldn't get access of inside. Type of Valuation Residential Flat Value 	
5. Type of Loan 6. Report Format 7. Date of Valuation 8. Date of Survey 9. Type of the Property 10. Type of Survey 10. Type of Survey 11. Business Loan now NPA Ac V-L1 (Basic) Version: 8.0_2019 7 October 2019 17 June 2019 Residential Apartment in low rise building Only photographs taken (No sample measurement ver couldn't get access of inside.	
6. Report Format V-L1 (Basic) Version: 8.0_2019 7. Date of Valuation 7 October 2019 8. Date of Survey 17 June 2019 9. Type of the Property Residential Apartment in low rise building 10. Type of Survey Only photographs taken (No sample measurement ver couldn't get access of inside.	
7. Date of Valuation 7 October 2019 8. Date of Survey 17 June 2019 9. Type of the Property Residential Apartment in low rise building 10. Type of Survey Only photographs taken (No sample measurement ver couldn't get access of inside.	
9. Type of the Property Residential Apartment in low rise building Only photographs taken (No sample measurement ver couldn't get access of inside.	
9. Type of the Property Residential Apartment in low rise building 10. Type of Survey Only photographs taken (No sample measurement ver couldn't get access of inside.	
10. Type of Survey Only photographs taken (No sample measurement ver couldn't get access of inside.	
couldn't get access of inside.	rification), since
<u> </u>	,, -
12. Report Type Plain Asset Valuation	
13. Surveyed in presence of Owner's representative Name: Mr. Pradeep	
14. Purpose of Valuation For Distress Sale of mortgaged assets under NPA a/c	
15. Scope of the Report Non binding opinion on indicative estimated prosp	pective valuation
assessment of the property identified by property owner representative	
 Important Disclosures a. Legal aspects of the property have to be taken care advocate. b. Verification of authenticity of documents from originals from any Govt. deptt. has to be taken care by legal expt. c. This is just an opinion report on Valuation based or documents/ information provided to us by the client an upon in good faith of the property found as per the interpretative to us on site. d. Getting cizra map or coordination with revenue identification is a separate activity and is not part services. e. Measurement verification is only limited upto measurement against the documents produced to us. f. Drawing Map & design of the property is out of scope services. 	or cross checking pert/ advocate. In the copy of the nd has been relied information given in the owner/ owner officers for site of the Valuation sample random
SCIVICES.	
17. Documents provided for perusal Documents Requested Documents Provided	
	Documents Reference No.
	Documents
Total 04 documents requested. Total 01 documents provided.	Documents Reference No. NA
Total 04 documents Total 01 documents requested. provided. Sale Deed NA	Documents Reference No. NA
Total 04 documents Total 01 documents requested. provided. Sale Deed NA Copy of TIR Copy of TIR	Documents Reference No. NA NA NA
Total 04 documents requested. Sale Deed Copy of TIR Approved Map Total 01 documents provided. R Cotal 02 documents provided. Copy of TIR Approved Map NA	Documents Reference No. NA
Total 04 documents requested. Sale Deed Copy of TIR Approved Map R Total 01 documents provided. R Cotal 02 documents provided. Copy of TIR NA	NA NA NA NA NA NA
Total 04 documents requested. Sale Deed NA Copy of TIR Approved Map Last paid Municipal Tax Receipt NA Rotal 01 documents provided. Copy of TIR Copy of TIR NA NA	NA NA NA NA NA NA
Total 04 documents Total 01 documents provided.	NA
Total 04 documents requested. Sale Deed Copy of TIR Approved Map Last paid Municipal Tax Receipt NA NA 18. Documents received from 19. Identification of the property Total 01 documents provided. Sale Deed NA Copy of TIR Approved Map NA NA Receipt NA NA Receipt NA Cross checked from the boundaries of the property Mathematical in the deed Receipt NA Copy of TIR Approved Map NA Receipt NA Receipt NA NA Receipt NA NA Total 01 documents Provided. NA Copy of TIR Approved Map NA Receipt NA Receipt NA NA Receipt NA NA Total 01 documents Provided. Sale Deed NA Copy of TIR Approved Map NA Receipt NA Receipt NA NA Receipt NA NA Total 01 documents provided. Sale Deed NA Copy of TIR Approved Map NA Receipt NA Receipt NA NA Receipt NA NA Total 01 documents provided. Sale Deed NA Copy of TIR Approved Map NA Receipt NA Receipt NA NA Receipt NA NA Total 01 documents provided. Sale Deed NA Copy of TIR Approved Map NA Receipt NA Receipt NA Receipt NA Receipt NA Receipt NA NA	NA
Total 04 documents requested. Sale Deed NA Copy of TIR Approved Map Last paid Municipal Tax Receipt NA NA 18. Documents received from 19. Identification of the property (Identification of the property is only) NA Receipt NA Cross checked from the boundaries of the property Manual Copy of TIR Approved Map NA NA Receipt NA Cross checked from the boundaries of the property Manual Cross checked from the boundaries of the property Manual Cross checked from the boundaries of the property NA NA Done from the page plate displayed on the property	NA
Total 04 documents requested. Sale Deed NA Copy of TIR Approved Map Last paid Municipal Tax Receipt NA NA 18. Documents received from 19. Identification of the property (Identification of the property is only limited to cross verification from its Receipt NA NA NA Copy of TIR Approved Map NA NA Receipt NA NA Cross checked from the boundaries of the property Mentioned in the deed Done from the name plate displayed on the property	NA
Total 04 documents requested. Sale Deed NA Copy of TIR Approved Map Last paid Municipal Tax Receipt NA NA 18. Documents received from 19. Identification of the property (Identification of the property is only limited to cross verification from its Requested Total 01 documents provided NA Copy of TIR Copy of TIR Approved Map NA NA Receipt NA NA Copy of TIR Copy of TIR Approved Map NA NA Copy of TIR Copy of TIR Approved Map NA NA Copy of TIR Copy of TIR Approved Map NA NA Copy of TIR Copy of TIR Approved Map NA NA Copy of TIR Copy of TIR Approved Map NA NA Copy of TIR Copy of TIR Approved Map NA NA Copy of TIR Copy of TIR Approved Map NA NA Copy of TIR Copy of TIR Approved Map NA NA Copy of TIR Copy of TIR Approved Map NA NA Copy of TIR Copy of TIR Approved Map NA NA Copy of TIR Copy of TIR Approved Map NA NA Copy of TIR Copy of TIR Approved Map NA NA Copy of TIR Copy of TIR Approved Map NA NA Copy of TIR Copy of TIR Approved Map NA NA Copy of TIR Copy of TIR Approved Map NA NA Copy of TIR Copy of TIR Approved Map NA NA Copy of TIR Copy of TIR Approved Map NA NA Copy of TIR Copy of TIR Approved Map NA NA Copy of TIR Copy of TIR Approved Map NA NA NA Copy of TIR Copy of TIR Approved Map NA NA NA Copy of TIR Copy of TIR Copy of TIR Approved Map NA NA NA NA NA Copy of TIR Copy of TIR Copy of TIR Copy of TIR Approved Map NA NA NA NA NA NA NA N	NA
Total 04 documents requested. Sale Deed NA Copy of TIR Approved Map Last paid Municipal Tax Receipt NA NA 18. Documents received from 19. Identification of the property Imited to cross verification from its boundaries at site if mentioned in Receipt	NA N
Total 04 documents requested. Sale Deed NA Copy of TIR Approved Map Last paid Municipal Tax Receipt NA 18. Documents received from 19. Identification of the property (Identification of the property is only limited to cross verification from its boundaries at site if mentioned in the provided documents). Receipt Total 01 documents provided. NA Receipt NA NA NA NA NA NA Cross checked from the boundaries of the property mentioned in the deed Done from the name plate displayed on the property Identified by the owner/ owner's representative Identified by the owner/ owner's representative Improvided documents Improvided from local residents Improvided from local residents Identified by public Improvided from local residents Identified by public Improvided from local residents Identified by provided from local residents Identified by the local	NA N
Total 04 documents requested. Sale Deed NA Copy of TIR Approved Map Last paid Municipal Tax Receipt NA NA 18. Documents received from Identification of the property (Identification of the property is only limited to cross verification from its boundaries at site if mentioned in the provided documents). Copy of TIR Approved Map NA NA NA NA NA NA Cross checked from the boundaries of the property mentioned in the deed Done from the name plate displayed on the property	NA N
Total 04 documents requested. Sale Deed NA Copy of TIR Approved Map Last paid Municipal Tax Receipt NA NA 18. Documents received from 19. Identification of the property (Identification of the property is only limited to cross verification from its boundaries at site if mentioned in the provided documents). Copy of TIR Approved Map NA NA NA NA NA NA NA Ocouments received from the property is only limited to cross verification from its boundaries at site if mentioned in the provided documents).	NA N
Total 04 documents requested. Sale Deed NA Copy of TIR Copy of TIR Approved Map NA Last paid Municipal Tax Receipt NA 18. Documents received from 19. Identification of the property (Identification of the property limited to cross verification from its boundaries at site if mentioned in the provided documents). Cross checked from the boundaries of the property mentioned in the deed	NA N

M/S. NEO CORP INTERNATIONAL LTD.

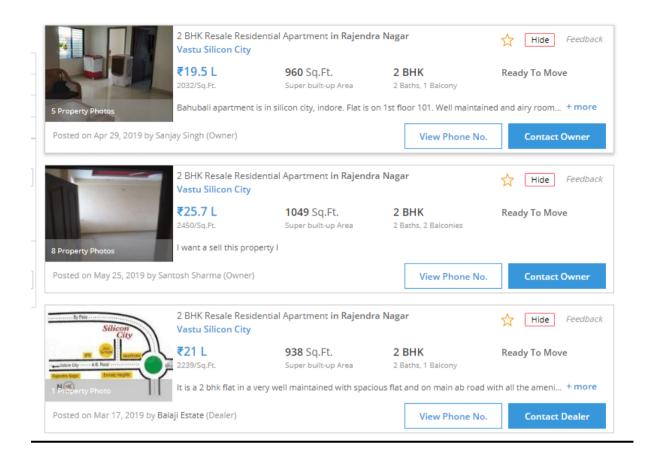


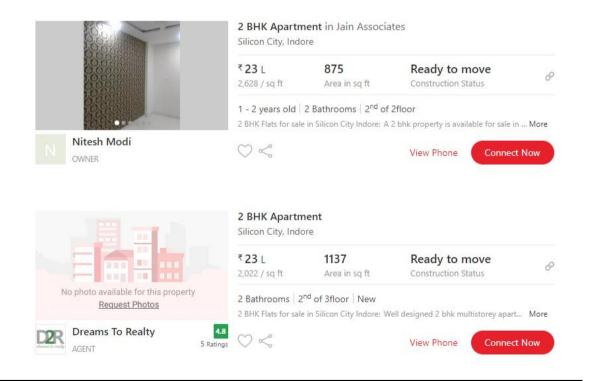
IV.	Google Map – Page No.15
V.	Photographs – Pages 16
VI.	Copy of Circle Rate – Pages 18
VII.	Survey Summary Sheet – Pages 02
VIII.	Valuer's Remark - Page No.19
IX.	Copy of relevant papers from the property documents referred in the
	Valuation – Pages 02

ENCLOSURE: III - REFERENCES ON PRICE TREND OF THE SIMILAR RELATED PROPERTIES AVAILABLE ON PUBLIC DOMAIN

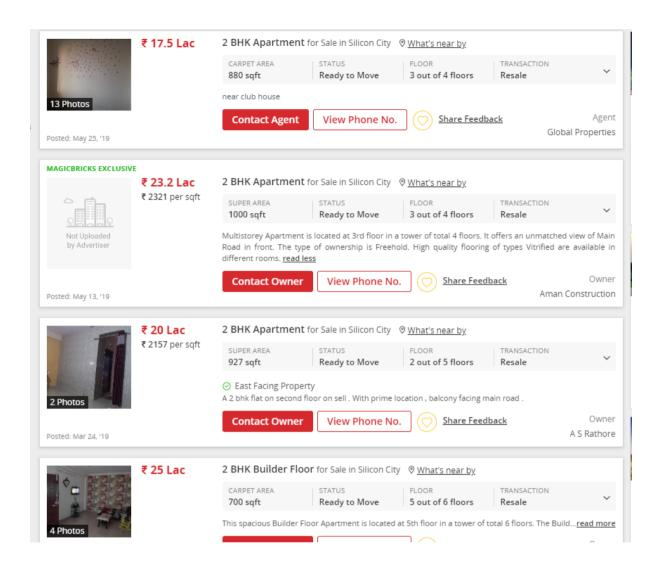
FILE NO.: RKA/FY19-20/MUM-56 Valuation TOR is available at www.rkassociates.org Page 12 of 21





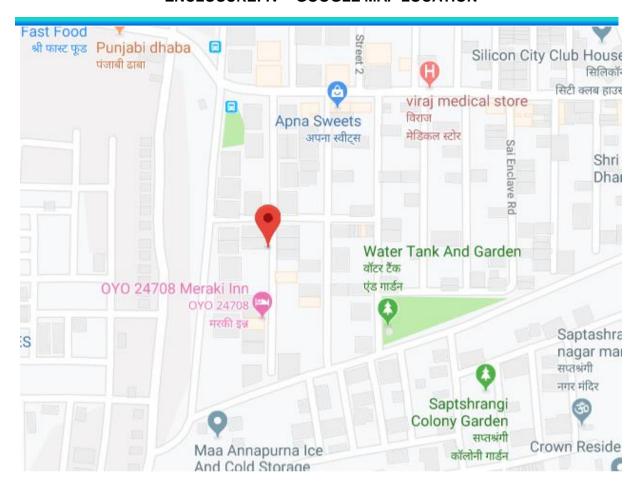


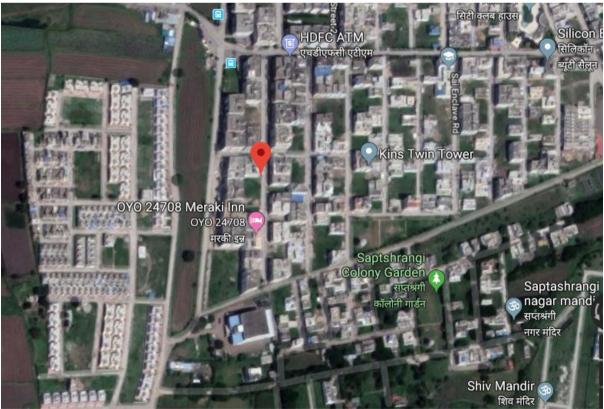







ENCLOSURE: IV - GOOGLE MAP LOCATION







ENCLOSURE: V - PHOTOGRAPHS OF THE PROPERTY













ENCLOSURE: VI - COPY OF CIRCLE RATE

																Find	
			PLOT (SQM)		BUIL	DING RESID	BUILDING RESIDENTIAL (SQM)		BUILDING COMMERCIAL (SQM)	COMMERCIA	AL (SQM)	виприме мисті (зом)	G MULTI	Agrica	Agriculture land 71 silicon		
S.N.	Moballa/Colony/ Society/Road/Village	Residential	Commercial	Industrial	RCC	RBC	Tin shade	Kaccha kabelu	Shop	Office	Godown	Residential	Commercial	Irrigated	Un irrigated	Sub Clause wise Residential	Previous wise Commercial
3	(2)	(3)	(4)	(5)	(9)	(1)	(8)	(6)	(10)	(11)	(12)	(13)	(14)	(13)	(91)	(11)	(18)
2903	PULAK CITY NIKALPUR MUNDI	14000	15000	14000	24000	23000	21000	19000	27000	26500	26000	20000	40000	14000000	14000000	14000	15000
2904	RADHE RIGENCY	11500	15500	11500	21500	20500	18500	16500	27500	27000	26500	23000	45000	11500000	11500000	11500	15500
2905	S. S. CITY (NIHALPUR MUNDI)	10000	12000	10000	20000	19000	17000	15000	24000	23500	23000	20000	40000	10000000	100000000	10000	12000
2906	SAHKAR NAGAR (HUKMAKHEDI)	11000	15000	11000	21000	20000	18000	16000	27000	26500	26000	18000	36000	11000000	110000000	11000	15000
2907	SAI, PERADISE NIHALPUR MUNDI	10000	13000	10000	20000	19000	0001	15000	25000	24500	24000	20000	40000	100000000	100000000	10000	13000
2908	SAPTASHRANGI NAGAR (NIHALPURMUNDI)	12000	15000	12000	22000	21000	00061	17000	27000	26500	26000	22000	44000	12000000	12000000	12000	15000
2909	SAIELIGHT TOWNSHIP (NIHALPUR MUNDI)	10000	12000	10000	20000	19000	17000	15000	24000	23500	23000	16000	32000	10000000	100000000	10000	12000
2910	SHIAL CHAYA (NHALPUR MUNDI)	9000	12000	9000	19000	18000	16000	14000	24000	23500	23000	25000	20000	9000000	90000000	9000	12000
2911	SHIV CITY (NIHALPURMUNDI)	14000	15000	14000	24000	23000	21000	19000	27000	26500	26000	25000	20000	14000000	14000000	14000	15000
2912	SHIVSAGAR (HUKMAKHEDI)	14000	18000	14000	24000	23000	21000	19000	30000	29500	29000	21000	4000	14000000	14000000	14000	18000
2913	SILICON CITY, SILICON TOWER, SHIV KUTIR, SHANTHESHVER TOWER, SHIVAM TOWER (NHALPURA MUNDI)	14000	15000	14000	24000	23000	21000	19000	27000	26500	26000	25000	30000	14000000	14000000	14000	15000
DCI.	Financial Year: 2018-2019 Name of District: INDORE	ORE														Page 338 of526	526
1																	

M/S. NEO CORP INTERNATIONAL LTD.



ENCLOSURE: VIII - VALUER'S REMARKS

1.	This Valuation report is prepared based on the copies of the documents/ information which interested organization or customer could provide to us out of the standard checklist of documents sought from them and further based on our assumptions and limiting conditions. All such information provided to us has been relied upon in good faith and we have assumed that it is true and correct. Verification or cross checking of the documents provided to us from the originals has not been done at our end.
_	· ·
2.	Legal aspects for eg. investigation of title, ownership rights, lien, charge, mortgage, lease, verification of documents, etc. have to be taken care by legal expert/ Advocate and same are not done at our end. It is assumed that the concerned Lender/ Financial Institution has asked for the valuation of that property for which the legal verification has
	been already taken and cleared by the competent Advocate before requesting for the Valuation report.
3.	Analysis and conclusions adopted in the report are limited to the reported assumptions, conditions and information
	came to our knowledge during the course of the work.
4.	Value varies with the Purpose/ Date/ Condition prevailing in the market. We recommend not to refer the indicative & estimated prospective Value of the asset given in this report if any of these points are different from the one mentioned aforesaid in the Report. We also recommend that the indicative estimated Value in the Valuation Report holds good only upto the period of 3 months from the date of Valuation.
5.	
5.	This report is having limited scope as per its fields & format to provide only the general basic idea of the value of the property prevailing in the market based on the documents/ data/ information provided by the client. The suggested indicative prospective estimated value should be considered only if transaction is happened as free market transaction.
6.	This Valuation report is prepared based on the facts of the property on the date of the survey. It is a well-known fact that the market value of any asset varies with time & socio-economic conditions prevailing in the country. In future property Market may go down, property conditions may change or may go worse, Property reputation may differ, Property vicinity conditions may go down or become worse, Property market may change due to impact of Govt. policies or effect of World economy, Usability prospects of the property may change, etc. Hence before financing, Banker/ FI should take into consideration all such future risk and should loan conservatively to keep the advanced money safe in case of the downward trend of the property value.
7.	Valuation of the same asset/ property can fetch different values in different situations. For eg. Valuation of a running/ operational shop/ hotel/ factory will fetch better value and in case of closed shop/ hotel/ factory it will have considerable lower value. Similarly an asset sold directly by an owner in the market will fetch better value and if the same asset/ property is sold by any financer due to encumbrance on it will fetch lower value. Hence before financing, Banker/ FI should take into consideration all such future risks and should loan conservatively to keep the advanced money safe in case of any such situation.
8.	Getting cizra map or coordination with revenue officers for site identification is not done at our end.
9.	Valuation is done for the property identified to us by the owner/ owner representative. At our end we have just cross verified the identification of the property with reference to the documents produced for perusal. Method by which identification of the property is carried out is also mentioned in the report clearly. Responsibility of identifying the correct property to the Valuer/ its authorized surveyor is solely of the client/ owner for which Valuation has to be carried out. It is requested from the Bank to cross check from their own records/ information if this is the same property for which Valuation has to be carried out to ensure that owner has not misled the Valuer company or misrepresented the property due to any vested interest.
10.	In India more than 70% of the geographical area is lying under rural/ remote/ non municipal/ unplanned area where the subject property is surrounded by vacant lands having no physical demarcation or having any display of property survey or municipal number / name plate on the property clearly. Even in old locations of towns, small cities & districts where property number is either not assigned or not displayed on the properties clearly and also due to the presence of multiple/ parallel departments due to which ownership/ rights/ illegal possession/ encroachment issues are rampant across India and due to these limitations at many occasions it becomes tough to identify the property with 100% surety from the available documents, information & site whereabouts and thus chances of error, misrepresentation by the borrower and margin of chances of error always persists in such cases. To avoid any such chances of error it is advised to the Bank to engage municipal/ revenue department officials to get the confirmation of the property to ensure that the property shown to Valuer/ Banker is the same as for which documents are provided.
11.	If this Valuation Report is prepared for the Flat/ dwelling unit situated in a Group Housing Society or Integrated Township then approvals, maps of the complete group housing society/ township is out of scope of this report and this report will be made for the specific unit based on the assumption that complete Group Housing Society/ Integrated



	Township must be approved in all respect
12.	Due to fragmented & frequent change in building/ urban planning laws/ guidelines from time to time, different laws/ guidelines between regions/ states and no strict enforceability of Building Bye-Laws in India specially in non-metro and scale b & c cities & Industrial areas, property owners many times extend or make changes in the covered area/ layout from the approved/ applicable limits. There are also situations where properties are decades old when there was no formal Building Bye-Laws applicable when the construction must have been done. Due to such discrete/ unplanned development in many regions sometimes it becomes tough to determine the exact lawful situation on ground for the Valuer. In case nothing specific is noted on the covered built-up area considered in the Valuation Report, the covered area present on the site as per site survey will be considered in the Valuation.
13.	Valuation is a subjective field and opinion may differ from consultant to consultant. To check the right opinion, it is important to evaluate the methodology adopted and various data point/ information/ factors/ assumption considered by the consultant which became the basis for the Valuation report before reaching to any conclusion.
14.	Value analysis of any asset cannot be regarded as an exact science and the conclusions arrived at in many cases will, of necessity, be subjective and dependent on the exercise of individual judgment. Given the same set of facts and using the same assumptions, expert opinions may differ due to the number of separate judgment decisions, which have to be made. Therefore, there can be no standard formula to establish an indisputable exchange ratio. In the event of a transaction, the actual transaction value achieved may be higher or lower than our indicative analysis of value depending upon the circumstances of the transaction. The knowledge, negotiability and motivations of the buyers and sellers and the applicability of a discount or premium for control will also affect actual price achieved. Accordingly, our indicative analysis of value will not necessarily be the price at which any agreement proceeds. The final transaction price is something on which the parties themselves have to agree. However our Valuation analysis can definitely help the stakeholders to make them informed and wise decision about the Value of the asset and can help in facilitating the arm's length transaction.
15.	This report is prepared on the RKA V-L1 (Basic) Valuation format as per the client requirement and scope of work. This report is having limited scope as per its fields & format to provide only the general estimated & indicative basic idea of the value of the property prevailing in the market based on the information provided by the client. No detailed analysis, audit or verification has been carried out of the subject property.
16.	This is just an opinion report and doesn't hold any binding on anyone. It is requested from the concerned Client/ Bank/ Financial Institution which is using this report for mortgaging the property that they should consider all the different associated relevant & related factors & risks before taking any business decision based on the content of this report.
17.	All Pages of the report including annexures are signed and stamped from our office. In case any paper in the report is without stamp & signature then this should not be considered a valid paper issued from this office.
18.	Defect Liability Period is <u>30 DAYS</u> . We request the concerned authorized reader of this report to check the contents, data and calculations in the report within this period and intimate us in writing if any corrections are required or in case of any other concern with the contents or opinion mentioned in the report. Corrections only related to typographical, calculation, spelling mistakes will be entertained within the defect liability period. No request for any illegitimate value revision, date change or any other change will be entertained other than the one mentioned above.
19.	R.K Associates encourages its customers to give feedback or inform concerns over its services through proper channel at valuers@rkassociates.org in writing within 30 days of report delivery. After this period no concern/complaint/proceedings in connection with the Valuation Services can be entertained due to possible change in situation and condition of the property.
20.	Our Data retention policy is of <u>ONE YEAR</u> . After this period we remove all the concerned records related to the assignment from our repository. No clarification or query can be answered after this period due to unavailability of the data.
21.	This Valuation report is governed by our (1) Internal Policies, Processes & Standard Operating Procedures, (2) R.K Associates Quality Policy, (3) Valuation & Survey Best Practices Guidelines formulated by management of R.K Associates, (4) Information input given to us by the customer and (4) Information/ Data/ Facts given to us by our field/ office technical team. Management of R.K Associates never gives acceptance to any unethical or unprofessional practice which may affect fair, correct & impartial assessment and which is against any prevailing law. In case of any indication of any negligence, default, incorrect, misleading, misrepresentation or distortion of facts in the report then it is the responsibility of the user of this report to immediately or atleast within the defect liability period bring all such act into notice of R.K Associates management so that corrective measures can be taken instantly.
22.	R.K Associates never releases any report doing alterations or modifications by pen. In case any information/ figure of this report is found altered with pen then this report will automatically become null & void.